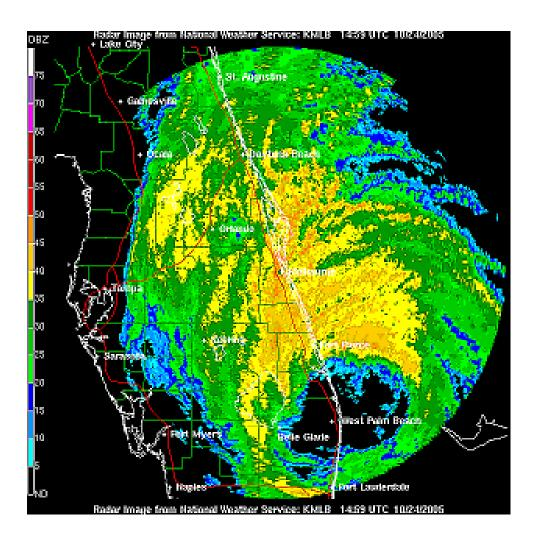
Hurricane Wilma October 23-24, 2005

Preliminary Summary Report for East Central Florida Damage Photos Storm Rainfall Map Operations Floor Photos National Hurricane Center Summary of Hurricane Wilma (pdf)



Damage Photos

Brevard County



Tornado Damage North of Sebastian Inlet Bridge



Tornado Damage North of Sebastian Inlet Bridge



Tornado Damage in West Melbourne



Tornado Damage in West Melbourne



Tornado Damage in West Melbourne



Flooding in West Cocoa

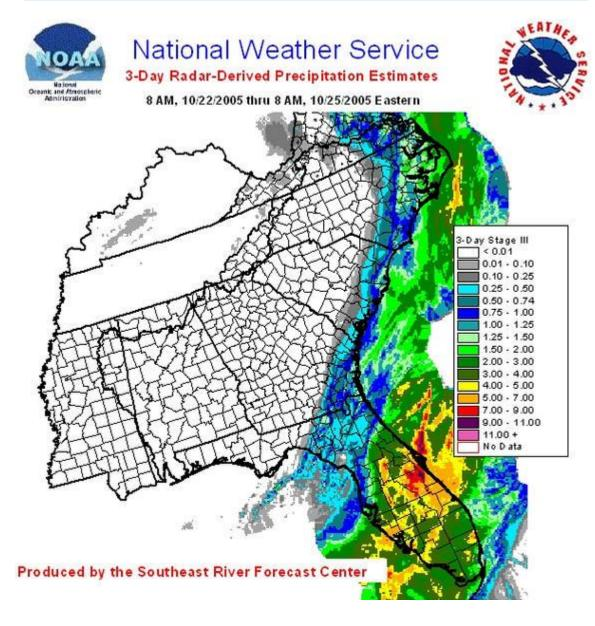


Trees Down near Sharpes



Flooding in Malabar


Hurricane Wilma Storm Total Rainfall




Operations Floor Photos October 24, 2005









Click here for knots to mph conversion POST TROPICAL CYCLONE REPORT...HURRICANE WILMA NATIONAL WEATHER SERVICE MELBOURNE FL

1110 AM EST THU JAN 12 2006

ADDED TORNADO INFORMATION PRECEDED BY *

COUNTIES INCLUDED...VOLUSIA...LAKE...ORANGE...SEMINOLE...OSCEOLA... BREVARD...INDIAN RIVER...OKEECHOBEE...ST. LUCIE...MARTIN

NOTE: ASOS SITES VRB AND FPR FAILED DURING OR PRIOR TO THE HEIGHT OF THE STORM. DATA FOR THESE SITES IS INCOMPLETE.

A. WIND DATA

ASOS......HIGHEST SUSTAINED WIND REPORTED (2-MINUTE AVERAGE)

COUNTY.....CITY (SID).....DIR/SPD (KT)...DATE/TIME (UTC) ST. LUCIE...FT. PIERCE (FPR)...320/45.....10/24/05...1606Z INDIAN RIVER.VERO BEACH (VRB)...050/35.....10/24/05...1353Z BREVARD....MELBOURNE (MLB)....330/42....10/24/05...1600Z ORANGE....ORLANDO (MCO)....010/35.....10/24/05...1212Z ORANGE....ORLANDO (ORL).....340/30.....10/24/05...1723Z LAKE....LEESBURG (LEE).....350/28.....10/24/05...1806Z SEMINOLE....SANFORD (SFB).....330/28.....10/24/05...1859Z VOLUSIA....DAYTONA BEACH (DAB)330/25.....10/24/05...1857Z

ASOS......HIGHEST GUST REPORTED

COUNTY.....CITY (SID).....DIR/SPD (KT)...DATE/TIME (UTC) ST. LUCIE....FT PIERCE (FPR)...320/68.....10/24/05...1604Z INDIAN RIVER.VERO BEACH (VRB)...060/48.....10/24/05...1352Z BREVARD.....MELBOURNE (MLB)...340/52....10/24/05...1535Z ORANGE.....ORLANDO (MCO)....360/42....10/24/05...1422Z ORANGE.....ORLANDO (ORL)....330/43....10/24/05...1723Z LAKE....LEESBURG (LEE)...350/35....10/24/05...1806Z SEMINOLE....SANFORD (SFB)....330/37....10/24/05...1749Z VOLUSIA....DAYTONA BEACH (DAB) 330/38.....10/24/05...1534Z

NASA WIND TOWER (ELEVATED) WINDS CAPE CANAVERAL (BREVARD COUNTY) AIR FORCE STATION MESONET TOWERS

TOWER LC39B(28.60N 80.60W AT 60 FEET AGL)HIGHEST SUSTAINED56 KNOTS AT 1640ZHIGHEST GUST82 KNOTS AT 1530Z

MARINE BUOY 41009 (20 NM E PORT CANAVERAL) WINDS HIGHEST SUSTAINED (DIR/SPD)...340/52 AT 10/24/05...1720Z (8-MIN AVG) HIGHEST GUST (DIR/SPD)......340/68 AT 10/24/05...1720Z

MARINE BUOY 41010 (120 NM E PORT CANAVERAL) WINDS HIGHEST SUSTAINED (DIR/SPD)...330/62 AT 10/24/05...2050Z (8-MIN AVG) HIGHEST GUST (DIR/SPD)......330/82 AT 10/24/05...2050Z

ADDITIONAL WIND OBSERVATIONS (UNOFFICIAL)

COUNTY.....DATE/TIME (UTC) BREVARD....PALM BAY COOP.....PEAK WIND..68 KNOTS..10/24/05 1602Z BREVARD....PATRICK AFB.....PEAK WIND..64 KNOTS..10/24/05 1521Z BREVARD....NWS MELBOURNE.....PEAK WIND..67 KNOTS..10/24/05 1607Z BREVARD....MELBOURNE F.I.T...PEAK WIND..64 KNOTS..10/24/05 1615Z

FLORIDA AUTOMATED WEATHER NETWORK (FAWN) (10 METERS AGL)

COUNTY......CITY......HIGHEST SUSTAINED WIND (DIR/SPD) (KT) ST LUCIE.....FT PIERCE.....325/50 AT 10/24/05...1115Z

 ORANGE......APOPKA......295/26 AT 10/24/05...1915Z

 ORANGE......AVALON......360/24 AT 10/24/05...0830Z

 OSCEOLA.....KENANSVILLE...335/21 AT 10/24/05...1345Z

 LAKE.....OKAHUMPKA.....350/17 AT 10/24/05...1230Z

 VOLUSIA.....PIERSON......350/11 AT 10/24/05...1330Z

 LAKE.....UMATILLA.....080/13 AT 10/24/05...0445Z

 PALM BEACH.JONATHAN DICKINSON MISSLE TRACKING ANNEX

 HIGHEST SUSTAINED..71 KNOTS 10/24/05 1310Z

 HIGHEST GUST......99 KNOTS 10/24/05 1314Z

MARTIN....MARTIN COUNTY EOC AT HOBE SOUND HIGHEST GUST.....90 KNOTS 10/24/05 1658Z

MARTIN.....STUART SKYWARN SPOTTER 27.13N 80.20W HIGHEST GUST......94 KNOTS 10/24/05 1419Z

MARTIN....VESSEL ON SOUTH FORK OF ST LUCIE RIVER BOAT MAST ANEMOMETER 35 FEET ABOVE SEA LEVEL HIGHEST GUST.....116 KNOTS 10/24/05

BREVARD...F.I.T. DEPT. OF MARINE & ENVIRONMENTAL SYSTEMS SEAWARD END OF SEBASTIAN INLET NORTH JETTY HIGHEST SUSTAINED..74 KNOTS 10/24/05 1630Z HIGHEST GUST.....90 KNOTS 10/24/05 1630Z

BREVARD....PT CANAVERAL USCG HIGHEST SUSTAINED..45 KNOTS 10/24/05 1500Z HIGHEST GUST......69 KNOTS 10/24/05 1505Z

B. PRESSURE DATA

ASOS.....LOWEST MEAN SEA LEVEL PRESSURE REPORTED

COUNTY.....CITY....PRES/MB...DATE/TIME (UTC)

 ST. LUCIE....FT. PIERCE (FPR)....968.5....10/24/05...1448Z

 INDIAN RIVER.VERO BEACH (VRB)....975.3....10/24/05...1531Z

 BREVARD.....MELBOURNE (MLB)....987.1....10/24/05...1520Z

 ORANGE.....ORLANDO (MCO).....994.6....10/24/05...1437Z

 ORANGE.....ORLANDO (ORL).....997.0....10/24/05...1434Z

 LAKE.....DEESBURG (LEE).....999.0....10/24/05...1846Z

 SEMINOLE....SANFORD (SFB)......995.9....10/24/05...1820Z

 VOLUSIA.....DAYTONA BEACH (DAB).....997.3....10/24/05...1857Z

BREVARD.....KSC SLF......992.0....10/24/05...1755Z BREVARD.....PT CANAVERAL USCG....992.0....10/24/05...1600Z

MARINE BUOYS LOWEST PRESSURE (MB) 41009.....20 E PORT CANAVERAL.....985.2.....10/24/05...1720Z 41010.....120 E PORT CANAVERAL.....969.5......10/24/05...1950Z

ADDITIONAL PRESSURE OBSERVATIONS (UNOFFICIAL)

MARTIN....VESSEL ON SOUTH FORK OR ST. LUCIE RIVER 992.0....10/24/05

BREVARD....F.I.T. DEPT. OF MARINE & ENVIRONMENTAL SYSTEMS SEAWARD END OF SEBASTIAN INLET NORTH JETTY 973.0....10/24/05...1630Z BREVARD.....PALM BAY COOP......991.5.....10/24/05...1602Z

C. STORM TOTAL RAINFALL

ASOS/COOP RAINFALL

COUNTY......LOCATION.....TOTAL RAINFALL (IN) ST. LUCIE.....FT. PIERCE ARPT.....5.47 ST. LUCIE.....FT. PIERCE COOP.....6.02 INDIAN RIVER....VERO BEACH ARPT.....5.53 BREVARD......PALM BAY COOP......5.47 BREVARD.....4.25 BREVARD......MELBOURNE NWS COOP...4.96 BREVARD......SCOTTSMORR COOP.....6.37 BREVARD.....6.90 OSCEOLA.......KISSIMMEE COOP......4.73 ORANGE......ORLANDO INTL......5.17 ORANGE......ORLANDO EXECUTIVE.....3.88 ORANGE......ORLANDO EAST COOP....4.61 LAKE.....4.88 SEMINOLE......SANFORD ARPT......3.59 VOLUSIA.........PONCE INLET COOP......3.07 VOLUSIA......DAYTONA BEACH ARPT...4.82(E) COUNTY...LOCATION......TOTAL RAINFALL (IN) BREVARD..KSC SHUTTLE LANDING FACILITY.....10.78 BREVARD..KENNEDY SPACE CENTER JUST NORTH OF TTS..13.26\$ BREVARD. PATRICK AFB.....6.95 \$ HIGHEST AMOUNT AT KSC. ADDITIONAL RAINFALL OBSERVATIONS (UNOFFICIAL) FLORIDA AUTOMATED WEATHER NETWORK (FAWN) COUNTY.....CITY.....RAINFALL (IN) ST LUCIE.....FT PIERCE.....6.09 OSCEOLA.....KENANSVILLE...5.64 LAKE......OKAHUMPKA.....5.33 VOLUSIA.....PIERSON.....2.80 LAKE.....4.29 ST. LUCIE.....PORT ST. LUCIE NWS STORM SPOTTER...9.03 D. STORM TIDES AND HEIGHTS AT THIS TIME THE ONLY STORM SURGE INFO AVAILABLE WAS FROM A VESSEL OWNER WHO WITNESSED A 6 FOOT RISE INSIDE THE ST. LUCIE INLET. E. BEACH AND INTRACOASTAL EROSION HURRICANE WILMA PRODUCED A BRIEF PERIOD OF ONSHORE WINDS FOLLOWED BY

STRONG NORTH WINDS ALONG THE COAST BETWEEN CAPE CANAVERAL AND JUPITER INLET. BEACH EROSION VALUES RANGE FROM 1 TO 3 FEET.

F. FLOODING

THE HEAVIEST RAINFALL FROM HURRICANE WILMA FELL ACROSS NORTHERN BREVARD AND NORTHEAST OSCEOLA COUNTIES. NASA GAUGES REPORTED 10 TO 13 INCHES OF RAIN. ABOUT 200 HOMES WERE FLOODED IN THE WESTERN PART OF THE CITY OF COCOA AND WEST MELBOURNE. TWELVE HOMES WERE ALSO FLOODED IN ST. CLOUD.

G. TORNADOES

* TORNADO-F0 10/23/05 1725 EST: A LONG TRACK MESOCYLONE FORMED OVER OKEECHOBEE COUNTY AND MOVED NORTHWARD PRODUCING TWO DOCUMENTED TORNADOES. THE FIRST TORNADO OCCURRED IN AND JUST NORTH NORTH OF FORT DRUM. NUMEROUS REPORTS OF PUBLIC SIGHTNINGS OF A TORNADO WERE RECEIVED AND A GROUND SURVEY REVEALED TREE DAMAGE INDICATIVE OF A TORNADO TRACK CROSSING HIGHWAY 441 BETWEEN FORT DRUM AND YEEHAW JUNCTION. THE SECOND TORNADO TOUCH DOWN IS DESCRIBED BELOW.

* TORNADO-F0 10/23/05 1805 EST: SEVERAL PUBLIC REPORTS WERE RECEIVED OF A TORNADO IN INDIAN RIVER COUNTY...10 MILES EAST OF YEEHAW JUNCTION. A GROUND SURVEY CONFIRMED TREE DAMAGE IN THIS AREA ALONG STATE ROAD 60.

TORNADO-F0 10/23/05 2030 EST: A LONG LIVED TROPICAL RAIN BAND MESOCYCLONE MOVED UP THE WESTERN BORDER OF BREVARD COUNTY AND PRODUCED A BRIEF F0 TORNADO IN NORTH ROCKLEDGE AND SOUTH COCOA. THE TORNADO DESTROYED A SMALL PORCH AT A RESTAURANT AND DAMAGED THE ROOF OF AN APARTMENT BUILDING. JUST NORTH OF THE AREA POWER TRANSFORMERS WERE DESTROYED ON US HIGHWAY 520 WEST OF THE INTRACOASTAL WATERWAY. THE TORNADO CROSSED THE INTRACOASTAL WATERWAY AND DESTROYED POWER TRANSFORMERS ON NORTH MERRITT ISLAND ABOUT A MILE NORTH OF HIGHWAY 520.

TORNADO-F1 10/24/05 0635 EST: A RAINBAND MOVING NORTHWEST TOWARD THE BREVARD COAST PRODUCED AN F1 TORNADO THAT DESTROYED A BEACH FRONT HOME ABOUT 3 MILES NORTH OF SEBASTIAN INLET. THE TORNADO REMOVED THE UPPER FLOOR OF A HOUSE THAT WAS BUILD OVER A GROUND LEVEL GARAGE. THE ONLY OCCUPANT WAS A WOMAN WHO ESCAPED SERIOUS INJURY.

TORNADO-F0 10/24/05 0640 EST: THE SAME MESOCYCLONE CONTINUED NORTHWEST AND BRIEFLY TOUCHED DOWN IN PALM BAY. WITNESSES OBSERVED IT STRIKING POWER TRANSFORMERS.

TORNADO-F1 10/24/05 0650 EST: THE THIRD TOUCHDOWN OF THIS LONG TRACK MESOCYCLONE WAS AN F1 TORNADO IN WEST MELBOURNE. THE TORNADO DESTROYED A LARGE SECTION OF AN APARTMENT ROOF, OVERTURNED A CAR AND DAMAGED TWO OTHERS. IT BLEW DOWN FENCES AND TREES.

H. STORM EFFECTS...DAMAGE AND IMPACTS BY COUNTY.

VOLUSIA COUNTY...THE ROOF OF ONE HOME AND A HOME UNDER CONSTRUCTION WERE SEVERELY DAMAGED IN DAYTONA BEACH SHORES. A FEW TREES AND POWER LINES WERE DOWN.

BREVARD COUNTY...MINOR WIND DAMAGE WAS REPORTED ACROSS THE COUNTY WITH TREES AND POWER LINES DOWN. THE NORTHERN PART OF THE COUNTY RECEIVED FROM 10 TO 13 INCHES OF RAIN IN SOME LOCATIONS. NUMEROUS HOMES HAD FLOOD WATER SEEPING INTO THEM FROM WEST MELBOURNE NORTH TO COCOA AND MIMS.

INDIAN RIVER COUNTY...MINOR WIND DAMAGE WAS REPORTED ACROSS THE COUNTY WITH TREES AND POWER LINES DOWN. A COMMUNICATIONS TOWER WAS BLOWN DOWN DAMAGING THE COUNTY EMERGENCY OPERATIONS CENTER. ST. LUCIE COUNTY...THE EYEWALL OF HURRICANE WILMA PASSED JUST SOUTH OF ST. LUCIE COUNTY. THE STRONGEST WINDS OCCURRED AS THE WINDS BACKED TO THE NORTH WITH WILMA JUST OFFSHORE TO THE EAST. ESTIMATED WIND GUSTS OF 100 PLUS MPH OCCURRED ALONG THE BEACHES. INLAND WIND ESTIMATES WERE NEAR 70 TO 80 MPH. AT LEAST TWO MOBILE HOMES IN THE SPANISH LAKES COMMUNITY WERE DESTROYED WITH WIDESPREAD DAMAGE TO PORCHES, AWNINGS AND SCREEN ENCLOSURES. A MINOR LEAGUE BASEBALL FIELD WAS SEVERELY DAMAGED AS WAS THE ROOF OF THE ST. LUCIE COUNTY CIVIC CENTER.

MARTIN COUNTY...NOT AVAILABLE.

OKEECHOBEE COUNTY...THE STRONGEST WINDS IN OKEECHOBEE COUNTY WERE OUT OF THE NORTHEAST THROUGH NORTHWEST AS HURRICANE WILMA PASSED TO THE EAST. WIND SPEEDS IN THE 70S TO UPPER 80S WERE RECORDED BUT MOST WIND EQUIPMENT FAILED BEFORE RECORDING THE MAXIMUM WIND IN THE HURRICANE. MOST DAMAGE OCCURRED IN THE SOUTH PART OF THE COUNTY AND AROUND LAKE OKEECHOBEE. ABOUT 800 RESIDENCES WERE DAMAGED. OF THESE TWENTY NINE WERE DESTROYED AND 114 RECEIVED MAJOR DAMAGE. THE OKEECHOBEE CITY WATER PLANT WAS SHUT DOWN DUE TO THE QUALITY OF THE WATER IN LAKE OKEECHOBEE. THREE HANGERS WERE DESTROYED AND 2 SUSTAINED MAJOR DAMAGE AT OKEECHOBEE AIRPORT. TWO AIRPLANES WERE OVERTURNED. FIFTY COVERED BOAT SLIPS WERE DESTROYED AND 12 BOATS WERE DAMAGED OR SUNK.

LAKE COUNTY...NONE.

ORANGE COUNTY...NONE.

SEMINOLE COUNTY...NONE.

OSCEOLA COUNTY....HEAVY RAINS FLOODED 12 HOMES IN ST. CLOUD. ONE MOBILE HOME WAS DESTROYED IN KISSIMMEE. NUMEROUS HOMES AND MOBILE HOMES SUFFERED MINOR WIND DAMAGE TO AWNINGS AND PORCHES.

\$\$

DECKER/CARTWRIGHT/SPRATT