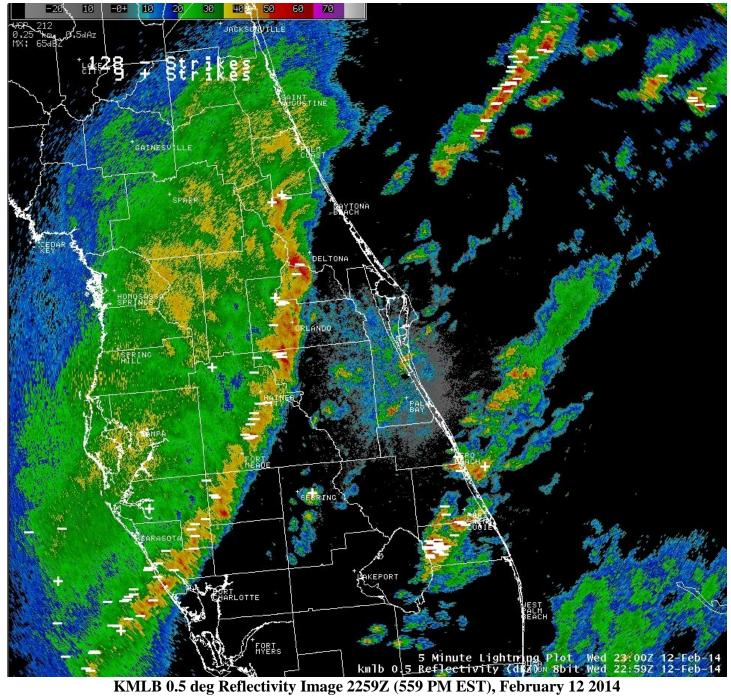
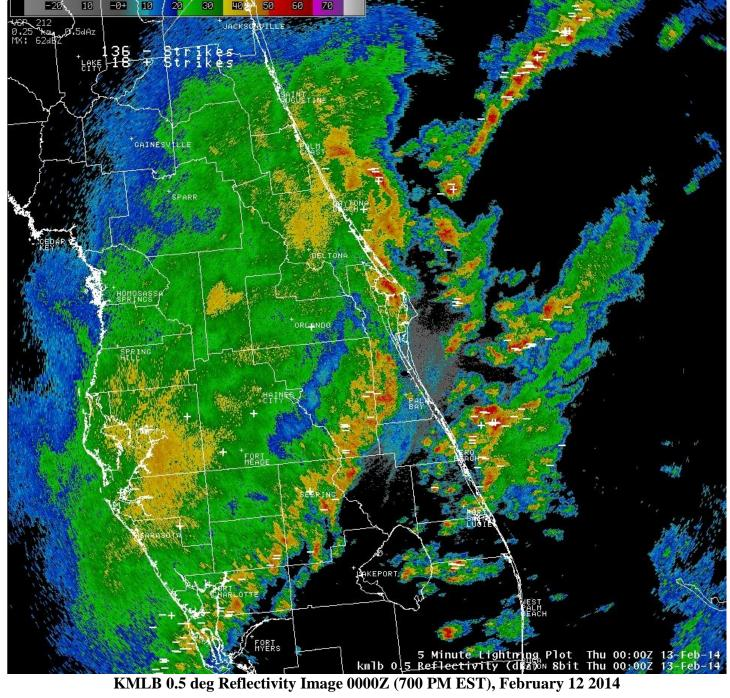
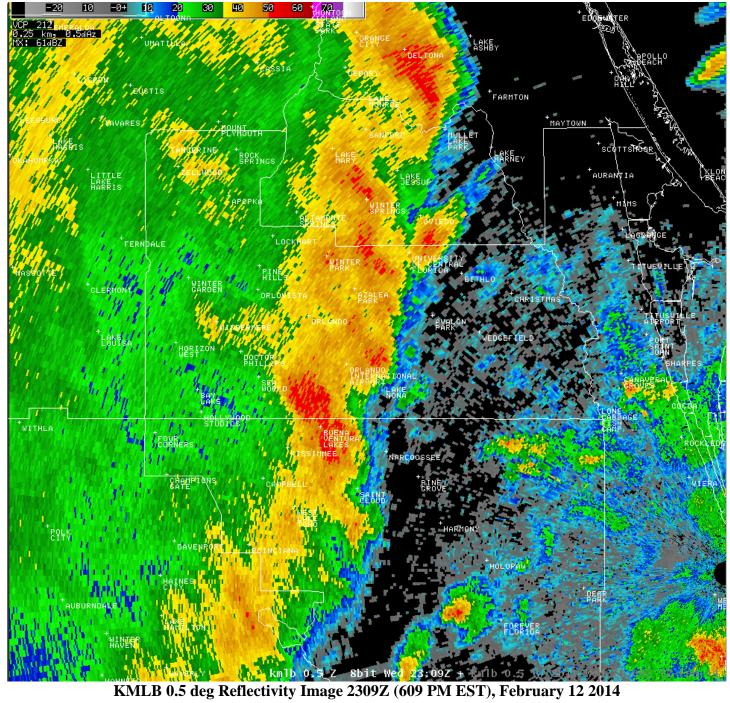
Severe Weather Event – February 12 2014 Surface Weather Map – 7 AM Feb 12 2014 -20 10 | -0+ 10 | 20 30 40 50 60 70 Surface Weather Map – 7AM Feb 13 2014 SAINT GUSTINE

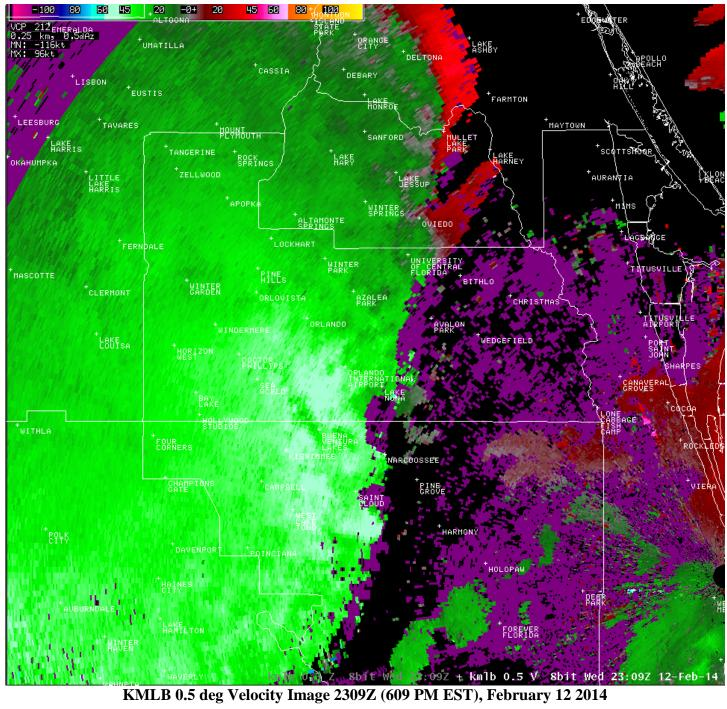
TMCO 0.6 deg Reflectivity Image 2159Z (459 PM EST), Feb 12 2014

5 Minute Lightring Plot Wed 22:00Z 12-Feb-14 0.6 tmco Long Rng Refl (de2) 8bit Wed 21:59Z 12-Feb-14









Damage Pictures in Saint Cloud



Local Storm Reports

NWUS52 KMLB 131949

LSRMLB

PRELIMINARY LOCAL STORM REPORT

NATIONAL WEATHER SERVICE MELBOURNE FL

248 PM EST THU FEB 13 2014

..TIME... ..EVENT... ...CITY LOCATION... ...LAT.LON...
..DATE... ..MAG... ..COUNTY LOCATION..ST....SOURCE....
..REMARKS..

 0608 PM
 TSTM WND DMG
 2 SSW SAINT CLOUD
 28.70N 81.35W

 02/12/2014
 OSCEOLA
 FL
 EMERGENCY MNGR

AFTER EXAMINING PHOTOS AND INFORMATION PROVIDED BY
EMERGENCY MANAGEMENT OFFICIALS AND WSR-88D RADAR
DATA...IT HAS BEEN DETERMINED THAT STRAIGHT LINE
WESTERLY WINDS OF 60-75 MPH PRODUCED THE DAMAGE
IN SAINT CLOUD WEDNESDAY EVENING. THE DAMAGING WINDS
OCCURRED ALONG THE LEADING EDGE OF A RAPIDLY
ADVANCING SQUALL LINE. APPROXIMATELY A DOZEN HOMES
EXPERIENCED MAINLY MINOR DAMAGE...TO SOFFITS AND
ROOF SHINGLES. SEVERAL TREES...FENCES AND POWERLINES
WERE ALSO DAMAGED. INFORMATION AND PHOTOS PROVIDED BY
THE FOLLOWING AGENCIES ASSISTED WITH THE ASSESSMENT:
FLORIDA DIVISION OF EMERGENCY MANAGEMENT...OSCEOLA
COUNTY EMERGENCY MANAGEMENT...AND ST. CLOUD EMERGENCY
MANAGEMENT.

&&

\$\$

SPRATT

LSRMLB

PRELIMINARY LOCAL STORM REPORT...SUMMARY
NATIONAL WEATHER SERVICE MELBOURNE FL
1042 PM EST WED FEB 12 2014

..TIME... ...EVENT... ...CITY LOCATION... ...LAT.LON...

..DATE... ...MAG.... ..COUNTY LOCATION..ST.. ...SOURCE....

..REMARKS..

0525 PM HAIL MOUNT DORA 28.81N 81.64W

02/12/2014 E1.00 INCH LAKE FL PUBLIC

SOCIAL MEDIA REPORT OF QUARTER SIZE HAIL IN MOUNT DORA.

0528 PM TSTM WND GST OAKLAND 28.56N 81.63W

02/12/2014 M43.00 MPH ORANGE FL PUBLIC

PUBLIC WEATHER STATION MEASURED WIND GUST OF 38 KT/43

MPH.

0550 PM TSTM WND DMG 4 N ALTAMONTE SPRINGS 28.71N 81.38W

02/12/2014 SEMINOLE FL TRAINED SPOTTER

TREES UP TO ONE FOOT DIAMETER DOWN. FENCES DOWN IN MIDDLE

OF ROAD AND OTHER DEBRIS NEAR INTERSECTION OF E E

WILLIAMSON RD AND MARKHAM WOODS RD. IN LONGWOOD

0550 PM TSTM WND DMG LONGWOOD 28.70N 81.35W

02/12/2014 SEMINOLE FL BROADCAST MEDIA

WFTV BROADCAST MEDIA RELAYED AN IMAGE VIA SOCIAL MEDIA OF A LARGE TREE DOWN IN LONGWOOD. TIME ESTIMATED VIA RADAR. 0600 PM HAIL 5 SE CELEBRATION 28.27N 81.48W

02/12/2014 E1.00 INCH OSCEOLA FL BROADCAST MEDIA

WFTV CH9 RELAYED REPORT FROM SOCIAL MEDIA OF QUARTER SIZE
HAIL IN KISSIMMEE AT INDIAN CREEK SUBDIVISION ON
POINCIANA BLVD FOUR MILES SOUTH OF 192.

0600 PM HAIL 4 E INTERCESSION CITY 28.27N 81.44W

02/12/2014 M1.00 INCH OSCEOLA FL TRAINED SPOTTER

SKYWARN SPOTTER REPORTED QUARTER SIZE HAIL IN KISSIMMEE AT INTERSECTION OF CLAY STREET, PLEASANT HILL ROAD AND HOAGLAND BLVD.

0620 PM TSTM WND DMG 2 S SAINT CLOUD 28.21N 81.29W

02/12/2014 OSCEOLA FL EMERGENCY MNGR

SAINT CLOUD EMERGENCY MANAGER REPORTED MINOR ROOF DAMAGE
TO FOUR HOMES IN SWEETWATER CREEK SUBDIVISION. LOST
SHINGLES AND AWNINGS, GUTTERS DOWN, HOLE PUNCHED IN ONE
ROOF. EVENT TIME ESTIMATED FROM RADAR.

0630 PM HAIL SAINT LUCIE AIRPORT 27.49N 80.37W

02/12/2014 M0.75 INCH ST. LUCIE FL TRAINED SPOTTER

SKYWARN SPOTTER REPORTED PENNY SIZE HAIL AT SAINT LUCIE COUNTY INTERNATIONAL AIRPORT.

0635 PM TSTM WND GST 2 NNW SCOTTSMOOR 28.79N 80.88W

02/12/2014 E55.00 MPH BREVARD FL CO-OP OBSERVER

SCOTTSMOOR COOPERATIVE OBSERVER ESTIMATED WIND GUST TO 55 MPH, SUSTAINED WIND OF 35 MPH, TORRENTIAL RAIN CAUSING MINOR STREET FLOODING.

0640 PM TSTM WND GST 6 N EDGEWATER 29.05N 80.90W

02/12/2014 M59.00 MPH VOLUSIA FL MESONET

NEW SMYRNA BEACH WEATHER FLOW STATION REPORTED WIND GUST

OF 51 KT/59 MPH.

0700 PM TSTM WND GST PATRICK AIR FORCE BASE 28.24N 80.61W

02/12/2014 M48.00 MPH BREVARD FL ASOS

PATRICK AFB KCOF REPORTED WIND GUST OF 42 KT/48 MPH FROM

240 DEGREES.

0706 PM TSTM WND GST MELBOURNE AIRPORT 28.10N 80.64W

02/12/2014 M43.00 MPH BREVARD FL ASOS

MELBOURNE INTERNATIONAL AIRPORT ASOS MEASURED WIND GUST

TO 43 MPH FROM 280 DEGREES.

0725 PM TSTM WND GST 27 ENE PORT CANAVERAL 28.52N 80.17W

02/12/2014 M40.00 MPH AMZ572 FL BUOY

BUOY 41009 REPORTED A 35 KNOT/40 MPH WIND GUST FROM THE

SOUTH/180 DEGREES.

&&

\$\$

JRC