## Indian River County/Sebastian F1 Tornado June 24, 2001

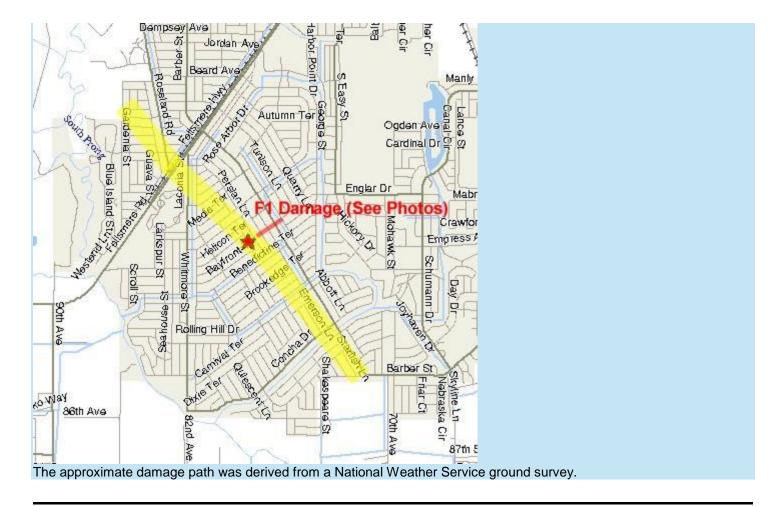


## Description

Severe thunderstorms spawned a weak (F0-F1) tornado which was responsible for property damage in Indian River County. The event occurred during the afternoon on Sunday (06/24/01) between 240 pm and 300 pm. The thunderstorms which spawned the tornado had been relatively benign as they moved east across the peninsula. However, as the storms approached the Brevard and Indian River County coasts they erupted into strong to severe thunderstorms. A tornado warning was issued when weather radar indicated strong rotation developing within a storm over Sebastian. Soon afterwards, reports from Sebastian Police Department indicated damage consistent with that of a severe thunderstorm and associated weak tornado. A damage survey team was dispatched Monday morning to investigate. The survey revealed a narrow, two mile long tornado damage path (generally up to about 50 yards wide). The path was oriented northwest to southeast and extended across the western portion of Sebastian in the Sebastian Highlands area. Damage due to the tornado was mostly minor (F0), consisting of downed trees, power lines, traffic lights, screen houses, and minor roof damage. However, the tornado earned it's F1 classification by briefly gaining strength and removing a large portion of a residential roof on Croquet Lane.

Damage swath center-point locations include...

Fellsmere Highway (CR 512) and Roseland Drive Croquet Lane and Capon Terrace Coverbrook Lane and Belfast Terrace Concha Drive and Barber Street Skyline Lane and Starfish Lane



## **Products**

SEVERE WEATHER STATEMENT NATIONAL WEATHER SERVICE MELBOURNE FL 229 PM EDT SUN JUN 24 2001

...A SEVERE THUNDERSTORM WARNING CONTINUES FOR BREVARD COUNTY UNTIL 245 PM EDT...

AT 229 PM EDT NATIONAL WEATHER SERVICE DOPPLER RADAR INDICATED A SEVERE THUNDERSTORM OVER THE TOWN OF CAPE CANAVERAL. ANOTHER WAS OVER THE KENNEDY SPACE CENTER...AND STILL ANOTHER WAS ALONG THE BARRIER ISLAND JUST NORTH OF SEBASTIAN INLET. THE STORMS WILL MOVE OFFSHORE BY 245 PM...PRODUCING WIND GUSTS TO 60 MPH. MOVE TO THE INTERIOR OF A STURDY BUILDING UNTIL THE STORMS MOVE OFFSHORE.

STAY TUNED TO LOCAL MEDIA OUTLETS OR NOAA WEATHER RADIO FOR THE LATEST SEVERE WEATHER INFORMATION.

BULLETIN - EAS ACTIVATION REQUESTED TORNADO WARNING NATIONAL WEATHER SERVICE MELBOURNE FL 240 PM EDT SUN JUN 24 2001 THE NATIONAL WEATHER SERVICE HAS ISSUED A

- \* TORNADO WARNING FOR... NORTHEASTERN INDIAN RIVER COUNTY IN EAST CENTRAL FLORIDA
- \* UNTIL 315 PM EDT
- \* AT 240 PM EDT...NATIONAL WEATHER SERVICE DOPPLER RADAR INDICATED A TORNADO OVER SEBASTIAN INLET...MOVING EAST AT 15 MPH.

THE SAFEST PLACE TO BE DURING A TORNADO IS IN A STRONG BUILDING ON THE LOWEST FLOOR IN AN INTERIOR ROOM AWAY FROM WINDOWS. GET UNDER A WORKBENCH OR OTHER PIECE OF STURDY FURNITURE. USE BLANKETS OR PILLOWS TO COVER YOUR HEAD AND BODY.

EVACUATE MOBILE HOMES OR VEHICLES FOR MORE SUBSTANTIAL SHELTER. IF NO SHELTER IS AVAILABLE... LIE FLAT IN THE NEAREST UNFLOODED DITCH... CULVERT...OR OTHER LOW SPOT AND COVER YOUR HEAD WITH YOUR HANDS. NEVER TRY TO OUTRUN A NEARBY TORNADO IN YOUR CAR.

SEVERE WEATHER STATEMENT NATIONAL WEATHER SERVICE MELBOURNE FL 251 PM EDT SUN JUN 24 2001


...A TORNADO WARNING CONTINUES FOR EASTERN INDIAN RIVER COUNTY UNTIL 315 PM EDT...


AT 246 PM EDT DOPPLER RADAR INDICATED A SEVERE THUNDERSTORM CAPABLE OF PRODUCING A TORNADO NEAR WABASSO...MOVING SOUTHEAST AT 15 MPH.

THE SEBASTIAN POLICE DEPARTMENT REPORTED TREES DOWN AND CARS FLIPPED AT 245 PM.

THIS IS STILL A DANGEROUS STORM. PEOPLE ALONG THE COAST OF INDIAN RIVER COUNTY SHOULD SEEK SHELTER UNTIL THE STORM MOVES OFFSHORE.

STAY TUNED TO LOCAL MEDIA OUTLETS OR NOAA WEATHER RADIO FOR THE LATEST SEVERE WEATHER INFORMATION.







Narrow tornado path through trees



Significant roof damage (F1) to home.



Different perspective of roof damage to same home.



Removed section of roof (inside view).





Demolished screen hourse of nearby home.

