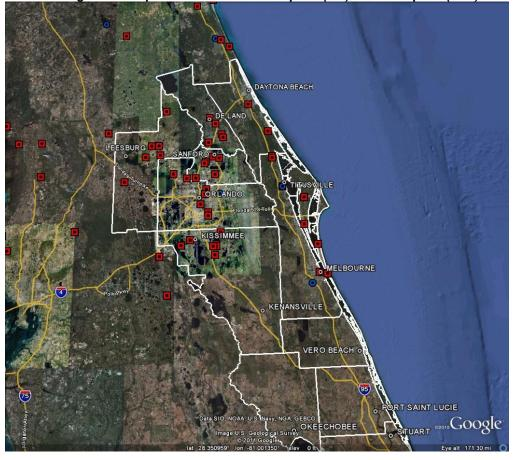
Widespread Wind Damage from Squall Line 03-30-11

A low pressure center was developing near the central Gulf coast early in the day and moved east along the Florida Gulf coast. A robust convective complex developed over the eastern Gulf to the south of the low and pushed a squall line across the peninsula. Widespread reports of wind damage along with hail up to two inches in diameter were reported across east central Florida during the late afternoon and early evening hours. The highest wind gusts were from Orlando Executive Airport with 74 mph, and a Kennedy Space Center wind tower (at 54 feet) with 85 mph. In addition to the two inch diameter hail in southern Brevard county, several other hail reports were received, a few with diameters the size of a quarter.





The following hail photos and video in Palm Bay, Brevard Co. are courtesy of Skywarn spotter Aaron Mitchell:



The following damage photos in Seminole County are courtesy of Seminole County Emergency Management:



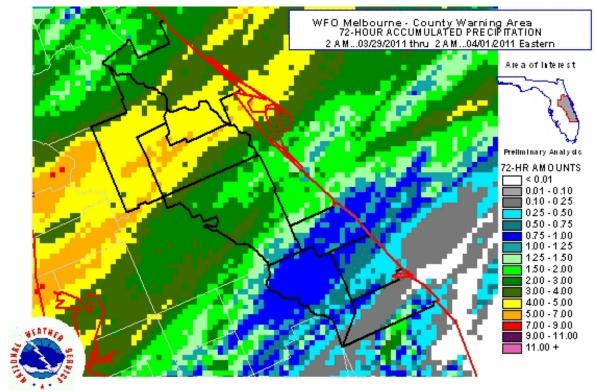
The following damage photos in Osceola County are courtesy of Osceola County Emergency Management:



The following damage photos in Brevard County are courtesy of Florida Today Newspaper:

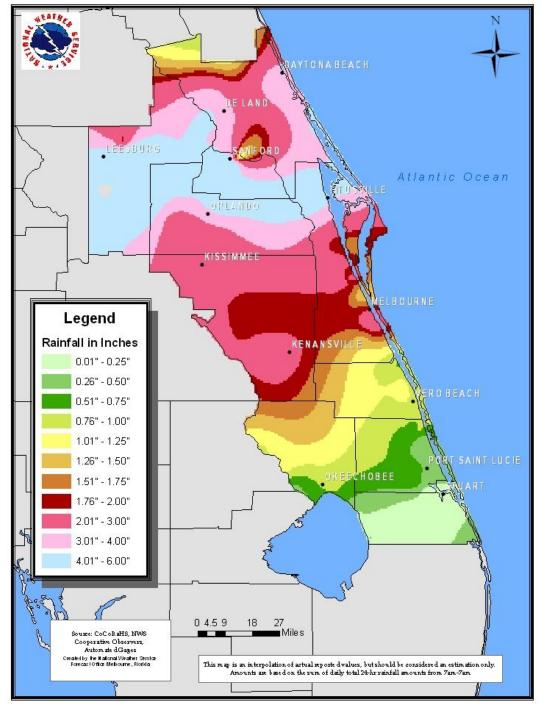


The gage analysis image below indicates distribution of heavy rains (the heaviest amounts fell on 3/30-3/31):



Produced by the Southeast River Forecast Center

March 30-31, 2011 Rainfall Totals



The following reports for 3/30 were issued in a Local Storm Report (LSR) by the National Weather Service in Melbourne:

000 NWUS52 KMLE LSRMLB	310106			
PRELIMINARY LOCAL STORM REPORTSUMMARY NATIONAL WEATHER SERVICE MELBOURNE FL 906 PM EDT WED MAR 30 2011				
		CITY LOCATION COUNTY LOCATION.		
0410 PM 03/30/2011	HAIL E0.88 INCH	5 W MALABAR BREVARD	FL	28.00N 80.66W TRAINED SPOTTER
	SPOTTER REPORTED	NICKEL HAIL POUNDI	NG HI	S HOUSE.
		5 WNW MALABAR BREVARD		
	SPOTTER REPORTED	D HAIL UP TO 2 INCHE	S ANE	STRONG WINDS.
0415 PM 03/30/2011	TSTM WND GST M56.00 MPH	LEESBURG LAKE	FL	28.81N 81.88W ASOS
	KLEE ASOS AT LEE GUST.	SBURG AIRPORT MEASU	IRED 4	9 KT/56 MPH WIND
0415 PM 03/30/2011	TSTM WND DMG	5 N MASCOTTE LAKE	FL	28.65N 81.88W TRAINED SPOTTER
	MULTIPLE LARGE 1	TREE LIMBS DOWN.		
0418 PM 03/30/2011		MELBOURNE BEACH BREVARD		28.07N 80.56W BROADCAST MEDIA
	ROOF RIPPED OFF	HOUSE. TIME IS ESTI	MATEL	BY RADAR.
0420 PM 03/30/2011	TSTM WND DMG	1 NNW EUSTIS LAKE		28.87N 81.70W TRAINED SPOTTER
	VERY LARGE OAK TREE UPROOTED. MULTIPLE 4 TO 5 INCH DIAMETER BRANCHES ON THE GROUND.			
0423 PM 03/30/2011	TSTM WND DMG			28.69N 81.55W PUBLIC
	TREES AND POWER LINES DOWN. GREENHOUSE DAMAGED.			
0430 PM 03/30/2011	TSTM WND DMG	2 NE EUSTIS LAKE	FL	28.87N 81.65W TRAINED SPOTTER
	ONE TREE DOWN			
0430 PM 03/30/2011		MOUNT DORA LAKE		28.81N 81.64W TRAINED SPOTTER
	ONE LARGE TREE L	DOWN ON ROUTE 46.		
0435 PM 03/30/2011	TSTM WND DMG	DEBARY VOLUSIA	FL	28.88N 81.31W PUBLIC

2 TREES DOWN.			
TSTM WND GST E60.00 MPH	4 W ALTAMONTE SPRI ORANGE		28.66N 81.46W TRAINED SPOTTER
ESTIMATED 60+ MPH SUSTAINED WINDS. TREE LIMBS DOWN AND POWER OUT.			
TSTM WND DMG	TAVARES LAKE	FL	28.80N 81.74W PUBLIC
MULTIPLE TREES DOWN ON ACORN COURT.			
2-3 TREES DOWN O	N I-95 SOUTH OF GAR	DEN S	Τ.
TSTM WND GST M74.00 MPH	3 WNW AZALEA PARK ORANGE	FL	28.56N 81.34W ASOS
KORL AT ORLANDO EXECUTIVE AIRPORT MEASURED 65 KT/74 MPH WIND GUST.			
	SANFORD SEMINOLE	FL	28.79N 81.28W PUBLIC
FENCE BLOWN ACROSS THE ROAD AND FIBERGLASS TABLETOP BLOWN OFF. FENCE POSTS SNAPPED OFF.			
ONE TREE DOWN AT	GOLDENROD AND SUNV.	ISTA .	ROADS.
TREES DOWN AT NO.	RTH ST AND SUNILAND	ST B.	LOCKING ROADWAY.
11 HOMES DAMAGED NEAR LA VISTA DR. 3 HOUSES HAD SEVERE DAMAGE, OTHERS WERE MODERATELY DAMAGED.			
HAIL E1.00 INCH	UNION PARK ORANGE	FL	28.56N 81.24W TRAINED SPOTTER
NICKEL SIZE HAIL WITH QUARTER SIZE MIXED IN AT WATERFORD LAKES SHOPPING CENTER.			
BACK PORCH BLOWN	OFF HOME.		
			28.76N 81.33W BROADCAST MEDIA
	TSTM WND GST E60.00 MPH ESTIMATED 60+ MP. POWER OUT. TSTM WND DMG MULTIPLE TREES D TSTM WND DMG 2-3 TREES DOWN O TSTM WND GST M74.00 MPH KORL AT ORLANDO WIND GUST. TSTM WND DMG FENCE BLOWN ACRO OFF. FENCE POSTS TSTM WND DMG ONE TREE DOWN AT TSTM WND DMG TREES DOWN AT NO TSTM WND DMG 11 HOMES DAMAGED DAMAGE, OTHERS W HAIL E1.00 INCH NICKEL SIZE HAIL LAKES SHOPPING C. TSTM WND DMG	TSTM WND GST 4 W ALTAMONTE SPRIME E60.00 MPH ORANGE ESTIMATED 60+ MPH SUSTAINED WINDS. POWER OUT. TSTM WND DMG TAVARES LAKE MULTIPLE TREES DOWN ON ACORN COURT. TSTM WND DMG TITUSVILLE BREVARD 2-3 TREES DOWN ON I-95 SOUTH OF GARM TSTM WND GST 3 WNW AZALEA PARK ORANGE KORL AT ORLANDO EXECUTIVE AIRPORT MUND GUST. TSTM WND DMG SANFORD SEMINOLE FENCE BLOWN ACROSS THE ROAD AND FIEL OFF. FENCE POSTS SNAPPED OFF. TSTM WND DMG ORLANDO ORANGE ONE TREE DOWN AT GOLDENROD AND SUNV. TSTM WND DMG ALTAMONTE SPRINGS SEMINOLE TREES DOWN AT NORTH ST AND SUNILAND TSTM WND DMG WINTER SPRINGS SEMINOLE TREES DOWN AT NORTH ST AND SUNILAND TSTM WND DMG WINTER SPRINGS TATAMONE SEMINOLE 11 HOMES DAMAGED NEAR LA VISTA DR. DAMAGE, OTHERS WERE MODERATELY DAMAG MALL UNION PARK E1.00 INCH ORANGE NICKEL SIZE HAIL WITH QUARTER SIZE I LAKES SHOPPING CENTER. TSTM WND DMG MELBOURNE BEACH BACK PORCH BLOWN OFF HOME.	TSTM WND GST 4 W ALTAMONTE SPRINGS ORANGE FL ESTIMATED 60+ MPH SUSTAINED WINDS. TREE POWER OUT. FL TSTM WND DMG TAVARES LAKE FL MULTIPLE TREES DOWN ON ACORN COURT. TSTM WND DMG TITUSVILLE BREVARD FL 2-3 TREES DOWN ON I-95 SOUTH OF GARDEN S TSTM WND GST 3 WNW AZALEA PARK M74.00 MPH ORANGE FL KORL AT ORLANDO EXECUTIVE AIRPORT MEASUR ORANGE FL FENCE BLOWN ACROSS THE ROAD AND FIBERGLA OFF. FENCE POSTS SNAFPED OFF. FL ONE TREE DOWN AT GOLDENROD AND SUNVISTA TSTM WND DMG ALTAMONTE SPRINGS SEMINOLE FL ONE TREE DOWN AT NORTH ST AND SUNILAND ST B TSTM WND DMG ALTAMONTE SPRINGS SEMINOLE FL 11 HOMES DAMAGED NEAR LA VISTA DR. 3 HOU DAMAGE, OTHERS WERE MODERATELY DAMAGED. FL 11 HOMES DAMAGED NEAR LA VISTA DR. 3 HOU DAMAGE, OTHERS WERE MODERATELY DAMAGED. FL 11 HOMES DAMAGED NEAR LA VISTA DR. 3 HOU DAMAGE, OTHERS WERE MODERATELY DAMAGED. FL 12 HAIL UNION PARK E1.00 INCH ORANGE FL MICKEL SIZE HAIL WITH QUARTER SIZE MIXED FL BACK PORCH BLOWN OFF HOME.

TREES DOWN ON 5 CARS IN WOFL PARKING LOT.

0447 PM 03/30/2011	TSTM WND DMG	DEBARY VOLUSIA	FL	28.88N 81.31W PUBLIC
	ONE 7-INCH DIAME' ON SEMINOLE DR.	TER TREE DOWN ALONG	WITH	NUMEROUS LIMBS
0447 PM 03/30/2011	TSTM WND DMG	DEBARY VOLUSIA		28.88N 81.31W PUBLIC
	TWO LARGE TREES	DOWN ON A HOME ON SN	IYRNA	DRIVE.
		4 NNW LAKE JESSUP SEMINOLE		
	KSFB AT ORLANDO : WIND GUST.	SANFORD AIRPORT MEAS	SURED	57 KT/65 MPH
	TSTM WND GST M60.00 MPH	5 S CONWAY ORANGE		
	KMCO AT ORLANDO . MPH WIND GUST.	INTERNATIONAL AIRPOP	rt mei	ASURED 53 KT/60
0450 PM 03/30/2011	TSTM WND DMG	DELAND VOLUSIA	FL	29.04N 81.30W TRAINED SPOTTER
	TREE DOWN PARTIA. ST.	LLY BLOCKING ROAD ON	N 2ND	STREET AT CYPRUS
0450 PM 03/30/2011	TSTM WND GST M58.00 MPH	5 ENE INTERCESSION OSCEOLA	CITY FL	
	KISM AT KISSIMMEN GUST.	E AIRPORT MEASURED S	51 KT,	/58 MPH WIND
0452 PM 03/30/2011		2 NNW DELTONA VOLUSIA		
	2 TREES UPROOTED WITH DIAMETERS UP TO ABOUT 6 INCHES.			
0455 PM 03/30/2011		5 SE ORLANDO ORANGE		28.45N 81.32W PUBLIC
	CAR PORT COLLAPSED AND ROOF DAMAGE ON KINGFISH ST. TIME ESTIMATED BY RADAR.			
0455 PM 03/30/2011	TSTM WND DMG	DELTONA VOLUSIA	FL	28.91N 81.21W TRAINED SPOTTER
	TREE LIMBS ACROSS ROAD AT INTERSECTION OF COURTLAND AND DOYLE.			
0455 PM 03/30/2011		1 SE WINTER PARK ORANGE		28.59N 81.33W PUBLIC
	ONE LARGE OAK TREE UPROOTED AT CORNER OF DUNBLANE AND WHITEHALL. TIME ESTIMATED BY RADAR.			
0500 PM 03/30/2011	HAIL E0.75 INCH	BITHLO ORANGE		28.57N 81.11W PUBLIC

PENNY SIZE HAIL ON CHULUOTA RD.

	HAIL E0.70 INCH	5 ENE ORLANDO INTE ORANGE		28.45N 81.24W PUBLIC	
	DIME HAIL AT FL-	DIME HAIL AT FL-528 AND FL-417.			
0505 PM 03/30/2011	TSTM WND DMG	1 NNW SCOTTSMOOR BREVARD	FL	28.78N 80.88W PUBLIC	
	THIGH-SIZED LIMBS DOWN. WINDS ESTIMATED AT 70 MPH.				
0507 PM 03/30/2011		5 WNW LADY LAKE MARION			
	MULTIPLE TREES DOWN				
	TSTM WND GST M46.00 MPH	DAYTONA BEACH VOLUSIA		29.21N 81.03W ASOS	
	KDAB AT DAYTONA BEACH AIRPORT MEASURED 40 KT/46 MPH WIND GUST.				
0509 PM 03/30/2011	TSTM WND DMG	2 S EDGEWATER VOLUSIA		28.94N 80.90W EMERGENCY MNGR	
	NUMEROUS LARGE OAK TREES DOWN OVER A 1/4 MILE RADIUS. TIME ESTIMATED BY RADAR.				
0510 PM 03/30/2011	TSTM WND DMG	3 SSE SAINT CLOUD OSCEOLA		28.20N 81.28W FIRE DEPT/RESCUE	
	ALUMINUM CANOPY ESTIMATED BY RAI	TRIM DAMAGED AT FIR DAR.	e sta	TION. TIME	
0510 PM 03/30/2011	TSTM WND DMG	4 SSE EAST LAKE TO OSCEOLA		28.25N 81.27W FIRE DEPT/RESCUE	
	LARGE TREE DOWN ON A HOUSE AND POWERLINES ON DELAWARE AVE. TIME ESTIMATED BY RADAR.				
0510 PM 03/30/2011		5 SSE CELEBRATION OSCEOLA	FL	28.26N 81.50W EMERGENCY MNGR	
	tree on house on	N OLD TAMPA HWY RD.			
0512 PM 03/30/2011		3 ene east lake to Osceola			
	TREE ON HOME ON	MARINA DR.			
0512 PM 03/30/2011		3 S EAST LAKE TOHO OSCEOLA		28.25N 81.29W FIRE DEPT/RESCUE	
	SCREEN PORCH ROOF BLOWN OFF AND WALLS BLOWN IN ON VERMONT AVE. TIME ESTIMATED BY RADAR.				
0512 PM 03/30/2011		3 SSE EAST LAKE TO OSCEOLA		28.26N 81.27W FIRE DEPT/RESCUE	
	TREE DOWN ON POU RADAR.	VERLINES ON 3RD ST.	TIME	ESTIMATED BY	
	HAIL E1.00 INCH	TITUSVILLE BREVARD		28.59N 80.82W TRAINED SPOTTER	

REPORT OF QUARTER SIZED HAIL ON THE A1A BRIDGE.

		<i>TITUSVILLE BREVARD</i>		
	TSTM WND GST M85.00 MPH	KENNEDY SPACE CENTI BREVARD		28.52N 80.68W OTHER FEDERAL
	54 FT TOWER NUMBER 0421 MEASURED 74 KT/85 MPH WIND GUST.			
	TSTM WND GST M64.00 MPH	KENNEDY SPACE CENTI BREVARD		
	KTTS AT KENNEDY . GUST.	SPACE CENTER MESUREI	D 56 I	KT/64 MPH WIND
0540 PM 03/30/2011	WATER SPOUT	MERRITT ISLAND BREVARD	FL	28.36N 80.69W PUBLIC
	WATERSPOUT REPORTED AT SYKES CREEK PARKWAY AND FL-520 CAUSWAY.			
		PATRICK AIRFORCE BA BREVARD		
	KCOF MEASURED 54	KT/62 MPH WIND GUS	Γ.	
0550 PM 03/30/2011		MERRITT ISLAND BREVARD		28.36N 80.69W PUBLIC
	WIND DAMAGE ALONG NORTH BANANA RIVER DRIVE AND CENTRAL AVE. PATIO DESTROYED AND LIFTED OVER HOUSE INTO FRONT YARD. DAMAGE TO WOODEN FENCES AND TREE LIMBS DOWN.			
0559 PM 03/30/2011	TSTM WND GST M59.00 MPH	MELBOURNE BREVARD	FL	28.08N 80.61W ASOS
	KMLB AT MELBOURNE INTERNATIONAL AIRPORT MEASURED 51 KT/58 MPH WIND GUST.			
	TSTM WND GST M40.00 MPH	3 ESE GIFFORD INDIAN RIVER		27.66N 80.36W MESONET
	WEATHER STATION MEASURED 35 KT/40 MPH WIND GUST.			
		1 SSW GIFFORD INDIAN RIVER		27.66N 80.42W ASOS
	KVRB AT VERO BEA GUST.	CH AIRPORT MEASURED	38 K.	T/44 MPH WIND

Last update 4/3/11 pg