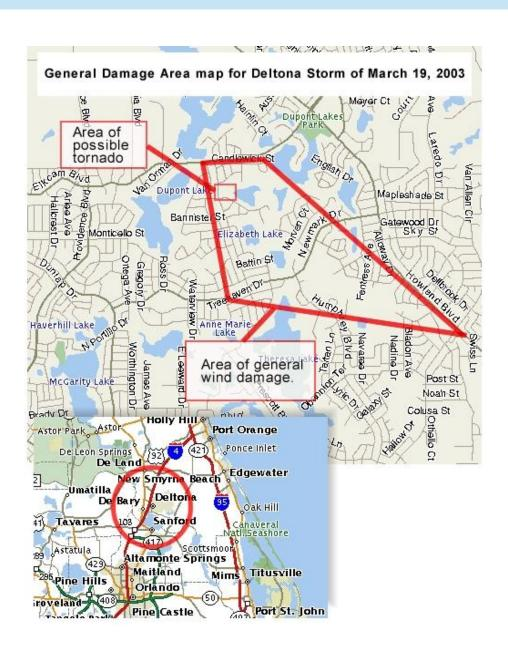
Deltona Storm of March 19, 2003

At 6:25 PM a severe thunderstorm warning was issued for the Deltona area of central Volusia County. Large hail began at 6:30 PM, and radar began to indicate a possible tornado, prompting a tornado warning to be issued for the area at 6:41 PM. Reports of more large hail, tree damage, and possible tornadoes continued to filter in, and radar continued to show that a tornado was possible as the parent thunderstorm moved east at 20 mph through 8 PM.

A storm survey conducted the next day by National Weather Service personnel uncovered minimal evidence of tornadic damage in the area, but widespread evidence of tree damage due to a downburst of winds from north to south across the southeast section of Deltona, in the direction of Osteen. Minimal evidence of a tornado was visible in the box on the map below. This was only evident in the direction to which a few trees were pushed and not in structural damage of any kind.

Any structural damage seen by the survey team was evidently the result of falling trees, and not by direct effect of wind itself.



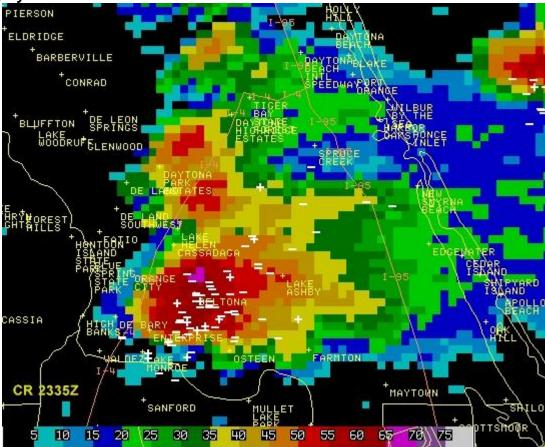
A few damage pictures:








Radar Imagery:



Composite Reflectivity at 6:35 PM EST



Composite Reflectivity at 6:45 PM EST



Storm Relative Motion at 6:45 PM EST



Storm Relative Motion at 7:01 PM EST

Products Issued:

WUUS52 KMLB 192323 SVRMLB FLC127-200015-

BULLETIN - EAS ACTIVATION REQUESTED SEVERE THUNDERSTORM WARNING NATIONAL WEATHER SERVICE MELBOURNE FL 625 PM EST WED MAR 19 2003

THE NATIONAL WEATHER SERVICE IN MELBOURNE HAS ISSUED A

- * SEVERE THUNDERSTORM WARNING FOR... CENTRAL VOLUSIA COUNTY IN EAST CENTRAL FLORIDA
- * UNTIL 715 PM EST
- * AT 625 PM EST...NATIONAL WEATHER SERVICE DOPPLER RADAR INDICATED A CLUSTER OF SEVERE THUNDERSTORM OVER ORANGE CITY AND DELTONA... MOVING NORTHEAST AT 5 TO 10 MPH.
- * THE SEVERE THUNDERSTORMS WILL BE...
 NEAR CASSADAGA...LAKE HELEN AT 635 PM EST

SEVERE THUNDERSTORMS PRODUCE DAMAGING WINDS IN EXCESS OF 58 MILES AN HOUR...DESTRUCTIVE HAIL...DEADLY LIGHTNING AND VERY HEAVY RAIN. IF THE STORM APPROACHES YOU...MOVE TO AN INTERIOR ROOM ON THE LOWEST FLOOR.

LAT...LON 2893 8140 2879 8127 2897 8091 2919 8110

\$\$ CRISTALDI

WFUS52 KMLB 192343 TORMLB FLC127-200015-

BULLETIN - EAS ACTIVATION REQUESTED TORNADO WARNING NATIONAL WEATHER SERVICE MELBOURNE FL 641 PM EST WED MAR 19 2003

THE NATIONAL WEATHER SERVICE IN MELBOURNE HAS ISSUED A

- * TORNADO WARNING FOR... SOUTHERN VOLUSIA COUNTY IN EAST CENTRAL FLORIDA
- * UNTIL 715 PM EST
- * AT 641 PM EST...NATIONAL WEATHER SERVICE DOPPLER RADAR INDICATED A SEVERE THUNDERSTORM CAPABLE OF PRODUCING A TORNADO OVER DELTONA...MOVING NORTHEAST AT 5 TO 10 MPH.
- * THE STORM IS EXPECTED TO...
 MOVE OVER DELTONA AND TOWARD LAKE ASHBY.

THIS STORM SHOWED SIGNS OF ROTATION AND COULD PRODUCE A TORNADO AT ANY TIME. DON'T GET CAUGHT OFF GUARD! THE STORM IS ALSO PRODUCING EXCESSIVE LIGHTNING.

IF YOU ARE IN THE PATH OF A TORNADO...THE SAFEST PLACE IS IN A STRONG BUILDING ON THE LOWEST FLOOR. MOVE TO AN INTERIOR ROOM SUCH AS A BATHROOM OR CLOSET. KEEP AWAY FROM WINDOWS. IF NECESSARY...GET UNDER A WORKBENCH OR OTHER PIECE OF STURDY FURNITURE. USE BLANKETS OR PILLOWS TO COVER YOUR BODY.

LAT...LON 2894 8131 2880 8118 2902 8082 2920 8098

\$\$ 52

WFUS52 KMLB 200013 TORMLB FLC127-200045-

BULLETIN - EAS ACTIVATION REQUESTED TORNADO WARNING NATIONAL WEATHER SERVICE MELBOURNE FL 713 PM EST WED MAR 19 2003

THE NATIONAL WEATHER SERVICE IN MELBOURNE HAS ISSUED A

- * TORNADO WARNING FOR... VOLUSIA COUNTY IN EAST CENTRAL FLORIDA
- * UNTIL 745 PM EST
- * AT 713 PM EST...NATIONAL WEATHER SERVICE DOPPLER RADAR INDICATED A TORNADO 5 MILES NORTHEAST OF OSTEEN...MOVING NORTHEAST AT 15 MPH.
- * THE STORM IS EXPECTED TO CROSS RURAL VOLUSIA COUNTY AND CROSS I-95 WEST OF EDGEWATER THROUGH 745 PM

THE IMMEDIATE DANGER OF A TORNADO IS HIGH. VOLUSIA COUNTY EMO HAS AN UNCONFIRMED REPORT OF A TORNADO TOUCHING DOWN IN NORTHEAST DELTONA. THIS STORM ALSO HAS A HISTORY OF PRODUCING WIND DAMAGE AND LARGE HAIL.

PEOPLE IN THE PATH OF THIS STORM ARE URGED TO QUICKLY PREPARE FOR ITS APPROACH. THIS IS A DANGEROUS SITUATION! ACT NOW AS SECONDS CAN SAVE LIVES!

IF YOU ARE IN THE PATH OF A TORNADO...THE SAFEST PLACE IS IN A STRONG BUILDING ON THE LOWEST FLOOR. MOVE TO AN INTERIOR ROOM SUCH AS A BATHROOM OR CLOSET. KEEP AWAY FROM WINDOWS. IF NECESSARY...GET UNDER A WORKBENCH OR OTHER PIECE OF STURDY FURNITURE. USE BLANKETS OR PILLOWS TO COVER YOUR BODY. ABANDON YOUR MOBILE HOME OR RV FOR MORE SUBSTANTIAL SHELTER. IF YOU ARE CAUGHT OUTSIDE...GET INTO AN UNFLOODED DITCH OR LOW SPOT AND COVER YOUR HEAD WITH YOUR HANDS AND ARMS. ABANDON YOUR VEHICLE IF THE TORNADO IS NEARBY.

TORNADOES AT NIGHT ARE DIFFICULT TO SEE. WATCH FOR THE POPPING OF ELECTRIC LINES AND TRANSFORMERS OR LISTEN FOR THE SOUND OF LOUD RUMBLING AS THAT OF AN APPROACHING FREIGHT TRAIN. TORNADOES ARE OFTEN ASSOCIATED WITH STORMS WHICH ALSO PRODUCE LARGE HAIL AND EXCESSIVE LIGHTNING.

LAT...LON 2890 8124 2877 8109 2913 8061 2932 8082

FLC127-200115-

BULLETIN - EAS ACTIVATION REQUESTED TORNADO WARNING NATIONAL WEATHER SERVICE MELBOURNE FL 743 PM EST WED MAR 19 2003

THE NATIONAL WEATHER SERVICE IN MELBOURNE HAS ISSUED A

- * TORNADO WARNING FOR... SOUTHEASTERN VOLUSIA COUNTY IN EAST CENTRAL FLORIDA
- * UNTIL 815 PM EST
- * AT 743 PM EST...NATIONAL WEATHER SERVICE DOPPLER RADAR INDICATED A TORNADO 6 MILES WEST OF OAK HILL...OR ABOUT 6 MILES NORTHEAST OF MAYTOWN...MOVING EAST AT 20 MPH.
- * THE TORNADO IS EXPECTED TO BE...
 NEAR OAK HILL...APOLLO BEACH...ELDORA AT 755 PM EST

IF YOU ARE IN THE PATH OF A TORNADO...THE SAFEST PLACE IS IN A STRONG BUILDING ON THE LOWEST FLOOR. MOVE TO AN INTERIOR ROOM SUCH AS A BATHROOM OR CLOSET. KEEP AWAY FROM WINDOWS. IF NECESSARY...GET UNDER A WORKBENCH OR OTHER PIECE OF STURDY FURNITURE. USE BLANKETS OR PILLOWS TO COVER YOUR BODY. ABANDON YOUR MOBILE HOME OR RV FOR MORE SUBSTANTIAL SHELTER. IF YOU ARE CAUGHT OUTSIDE...GET INTO AN UNFLOODED DITCH OR LOW SPOT AND COVER YOUR HEAD WITH YOUR HANDS AND ARMS. ABANDON YOUR VEHICLE IF THE TORNADO IS NEARBY.

TORNADOES AT NIGHT ARE DIFFICULT TO SEE. WATCH FOR THE POPPING OF ELECTRIC LINES AND TRANSFORMERS OR LISTEN FOR THE SOUND OF LOUD RUMBLING AS THAT OF AN APPROACHING FRIEGHT TRAIN. TORNADOES ARE OFTEN ASSOCIATED WITH STORMS WHICH ALSO PRODUCE LARGE HAIL AND EXCESSIVE LIGHTNING.

LAT...LON 2896 8103 2878 8101 2880 8073 2899 8075

WWUS52 KMLB 192353 SVSMLB FLC127-200015-

SEVERE WEATHER STATEMENT NATIONAL WEATHER SERVICE MELBOURNE FL 654 PM EST WED MAR 19 2003

...A TORNADO WARNING CONTINUES FOR SOUTHERN VOLUSIA COUNTY UNTIL 715 PM EST...

AT 653 PM EST NATIONAL WEATHER SERVICE DOPPLER RADAR INDICATED A SEVERE THUNDERSTORM CAPABLE OF PRODUCING A TORNADO JUST NORTHEAST OF DELTONA...MOVING NORTHEAST AT 5 TO 10 MPH. THE STORM WILL MOVE TO AREAS BETWEEN LAKE ASHBY AND STATE ROAD 44 IN SOUTH CENTRAL VOLUSIA COUNTY.

LARGE HAIL...DAMAGING THUNDERSTORM WINDS AND EXCESSIVE LIGHTNING ARE ALSO EXPECTED WITH THIS STORM. PERSONS IN THE PATH OF THE STORM SHOULD TAKE COVER IMMEDIATELY!

STAY TUNED TO LOCAL MEDIA OUTLETS OR NOAA WEATHER RADIO FOR THE LATEST SEVERE WEATHER INFORMATION.

\$\$ 52

WWUS52 KMLB 200040 SVSMLB FLC127-200045-

SEVERE WEATHER STATEMENT NATIONAL WEATHER SERVICE MELBOURNE FL 740 PM EST WED MAR 19 2003

...A TORNADO WARNING CONTINUES FOR VOLUSIA COUNTY UNTIL 745 PM EST...

AT 736 PM EST NATIONAL WEATHER SERVICE DOPPLER RADAR INDICATED A TORNADO 6 MILES NORTH OF MAYTOWN AND 8 MILES WEST OF OAK HILL MOVING EAST TO NORTHEAST AT 20 MPH.

* THE STORM IS EXPECTED TO PASS NEAR... SOUTH EDGEWATER AND OAK HILL AROUND 745 PM EST

A WEATHER SPOTTER SIGHTED A TORNADO ON THE GROUND AT 723 PM ON THE EAST SIDE OF DELTONA.

TAKE THIS WARNING SERIOUSLY!!! THIS STORM HAS A HISTORY OF PRODUCING WIND DAMAGE AND LARGE HAIL. IN ADDITION...TWO REPORTS OF TORNADIC DAMAGE HAVE BEEN RECEIVED FROM THIS STORM.

STAY TUNED TO LOCAL MEDIA OUTLETS OR NOAA WEATHER RADIO FOR THE LATEST SEVERE WEATHER INFORMATION.

LAT...LON 2890 8124 2877 8109 2913 8061 2932 8082

\$\$

WWUS52 KMLB 200057 SVSMLB FLC009-127-200115-

SEVERE WEATHER STATEMENT
NATIONAL WEATHER SERVICE MELBOURNE FL
755 PM EST WED MAR 19 2003

- ...A TORNADO WARNING CONTINUES FOR SOUTHEASTERN VOLUSIA COUNTY UNTIL 815 PM...
- ...SEVERE THUNDERSTORM EXITING NORTHERN BREVARD COUNTY...
- ...SEVERE STORM CELLS ABOUT TO MERGE OVER SOUTHEAST VOLUSIA COUNTY...

AT 755 PM EST NATIONAL WEATHER SERVICE DOPPLER RADAR INDICATED A TORNADO NEAR THE OAK HILL AREA. ANOTHER SEVERE STORMS CELL MOVING OUT OF BREVARD COUNTY WAS ALSO MOVING TOWARD OAK HILL.

IF YOU LIVE ANYWHERE FROM SOUTH EDGEWATER TO OAK HILL AND APOLLO BEACH...YOU NEED TO TAKE COVER NOW!!!

STAY TUNED TO LOCAL MEDIA OUTLETS OR NOAA WEATHER RADIO FOR THE LATEST SEVERE WEATHER INFORMATION.

LAT...LON 2904 8090 2847 8052 2821 8062 2791 8046

WWUS52 KMLB 200117 SVSMLB FLC127-200130-

SEVERE WEATHER STATEMENT
NATIONAL WEATHER SERVICE MELBOURNE FL
816 PM EST WED MAR 19 2003

...THE TORNADO WARNING FOR EXTREME SOUTHEAST VOLUSIA COUNTY HAS BEEN ALLOWED TO EXPIRE...

AT 816 PM EST NATIONAL WEATHER SERVICE RADAR INDICATED THAT THE SEVERE THUNDERSTORM AND TORNADO HAD MOVED OFFSHORE SOUTHEAST VOLUSIA COUNTY...THUS THE WARNING HAS BEEN ALLOWED TO EXPIRE.

STAY TUNED TO LOCAL MEDIA OUTLETS OR NOAA WEATHER RADIO FOR THE LATEST SEVERE WEATHER INFORMATION.

\$\$

CRISTALDI

NWUS52 KMLB 200309 LSRMLB

03/19/03 VOLUSIA

PRELIMINARY LOCAL STORM REPORT
NATIONAL WEATHER SERVICE MELBOURNE FL
1008 PM EST WED MAR 19 2003

TIME (EST)	CITY LOCATION	STATE	EVENT/REMARKS
630 PM 03/19/03		FL	1.00 INCH HAIL ONE INCH HAIL REPORTED BY SKYWARN SPOTTER.
630 PM 03/19/03		FL	62 MPH WIND GUST SPOTTER REPLAYED A REPORT OF A MEASRUED 62 MPH WIND GUST AT 1969 ALLOWAY DRIVE.
640 PM 03/19/03		FL	1.00 INCH HAIL SKYWARN SPOTTER REPORTED 1 INCH HAIL.
640 PM 03/19/03		FL	0.75 INCH HAIL PUBLIC REPORT OF DIME SIZE HAIL NEAR THE CORNER OF ELKCAM AND PROVIDENCE BLVDS.
655 PM 03/19/03		FL	0.88 INCH HAIL HAIL UP TO NICKEL SIZE LASTED FOR 15 MINUTES. PUBLIC REPORT.
715 PM	DELTONA	FL	TORNADO

TIME ESTIMATED. VOLUSIA

COUNTY EMO REPORTED A
POSSIBLE TORNADO TOUCHING
DOWN ON EAST SIDE OF
DELTONA. NUMEROUS TREES
AND POWER LINES DOWN IN
THE CITY. BETWEEN 2 AND 4
HOMES SUFFERED DAMAGE.

723 PM 03/19/03	DELTONA VOLUSIA	FL	TORNADO SPOTTER RELAYED A REPORT OF A TORNADO TOUCHING DOWN AT THE INTERSECTION OF HOWLAND BLVD AND ELKCAM BLVD ON THE EAST SIDE OF DELTONA
	SCOTTSMOOR BREVARD	FL	0.88 INCH HAIL COOP OBSERVER REPORTED NICKEL SIZE HAIL.
759 PM 03/19/03	*	FL	0.75 INCH HAIL DIME SIZE HAIL AT MILE MARKER 247 ON I-95 NEAR OAK HILL. HAM REPORT.
800 PM 03/19/03		FL	WIND DAMAGE POWER LINES DOWN IN THE OAK HILL AREA. FROM VOLUSIA COUNTY S.O.