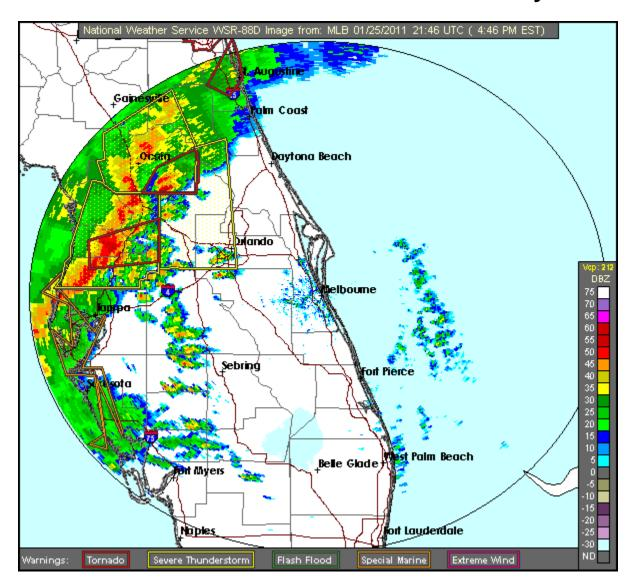
Severe Weather for East Central Florida January 25 2011



A line of stong to severe storms tracked eastward across East Central Florida during the late afternoon and evening hours of January 25th 2011. Hazardous Weather Outlooks ahead of the event alerted the public to the possibility of severe weather with advanced lead time for this time period (Tuesday) with the mention of the possibility of long tracked tornadoes and damaging straight line winds in the early morning Hazardous Weather Outlook on Monday. Forecast models continued to indicate the likelihood for severe storms: a strong upper level diffluent jet pattern, strong low level wind fields and increasing Convective Available Potential Energy (CAPE) and instability were forecast over East Central Florida by Tuesday afternoon.

As well as highlighting the upcoming weather threat in Hazardous Weather Outlooks a special <u>Public Information Statement</u> was issued at 6 PM Monday evening highlighting Tornado safety rules and the importance of making sure you have a NOAA Weather Radio set to alert and in good working order.

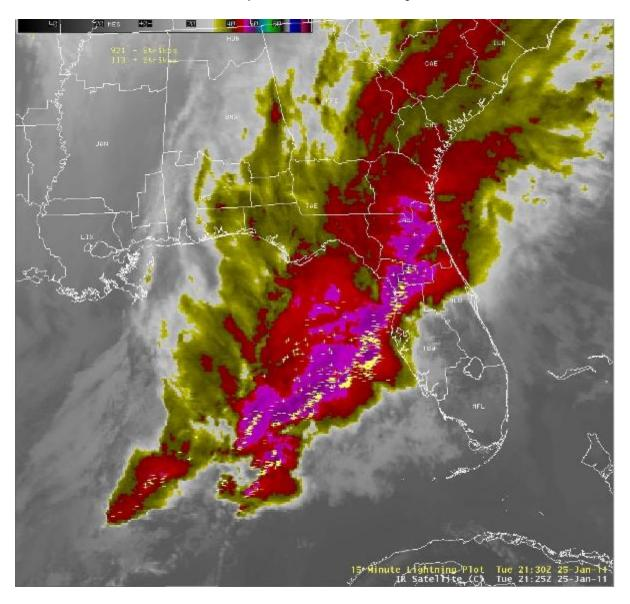
A Tornado Watch was issued for all of East Central Florida at 210 PM.

A <u>Special Weather Statement</u> was issued at 345 PM which gave advance warning to Lake county that severe storms with destructive winds were forecast to move into Lake county by 5 pm. A <u>Severe Thunderstorm Warning</u> was issued for Lake county, western Orange, western Seminole and northwest Volusia counties at 432 PM through 530 PM.

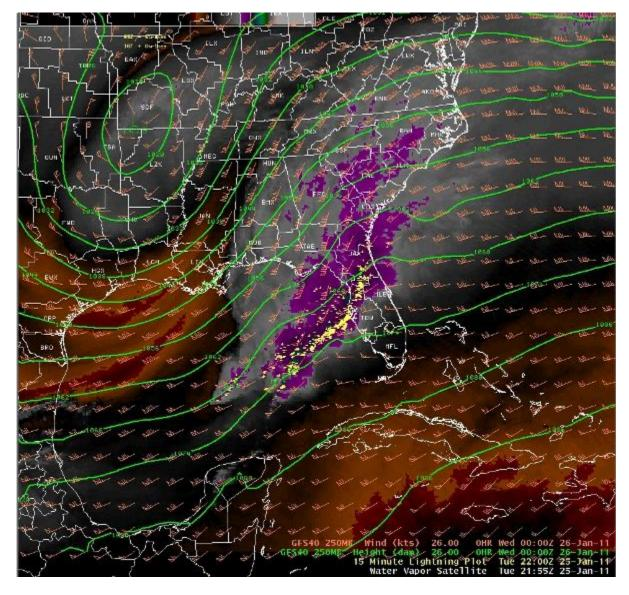
Numerous Severe Thunderstorm and <u>Tornado Warnings</u> were issued throughout the remainder of the late afternoon and evening as the convective line raced east across the Orlando Metro area toward the Volusia county coast. Transient mesocyclones and rotation were observed with several cells as they moved east to northeast ahead of and along the line. By evening, the main convective line had moved into central areas from Osceola and Brevard counties with discrete convective showers and thunderstorms developing ahead of

the line some with rotation. As the convection moved further south, more unidirectional flow and less activity out ahead of the main convective line slightly reduced the threat for discrete convection to produce tornadoes.

Wind damage was reported in multiple counties across East Central Florida. A NWS Storm Survey team has surveyed damage in the Mascotte-Groveland and Ferndale areas on Wednesday and has identified the damage due to thunderstorm winds.



IR Satellite Imagery at 425 PM EST on January 25, 2011.



Water Vapor Imagery and upper level winds at 455 PM EST January 25 2011.

PUBLIC INFORMATION STATEMENT NATIONAL WEATHER SERVICE MELBOURNE FL 600 PM EST MON JAN 24 2011

...TORNADO SAFETY INFORMATION...

WITH THE THREAT OF SEVERE WEATHER APPROACHING LATE TUESDAY INTO TUESDAY NIGHT...THIS IS A REMINDER FROM YOUR NATIONAL WEATHER SERVICE THAT KNOWING WHAT ACTIONS TO TAKE DURING THIS TIME WILL HELP KEEP YOU SAFE AND INFORMED.

JUST A FEW MINUTES CAN MAKE THE DIFFERENCE BETWEEN LIFE AND DEATH!

MAKE SURE YOU HAVE YOUR NOAA WEATHER RADIO IN GOOD WORKING ORDER... WITH FRESH BATTERIES IN CASE OF A POWER FAILURE. HAVING A NOAA WEATHER RADIO ALERT YOU OF AN APPROACHING TORNADO... ESPECIALLY IN THE MIDDLE OF THE NIGHT...HAS SAVED LIVES.

KNOW THE DIFFERENCE BETWEEN A WATCH AND A WARNING!

A TORNADO WATCH MEANS WEATHER CONDITIONS ARE FAVORABLE FOR SEVERE THUNDERSTORMS TO PRODUCE DAMAGING WINDS AND TORNADOES. A WATCH IS

ISSUED FOR SEVERAL COUNTIES AT A TIME AND IS USUALLY IN EFFECT FOR 6 OR MORE HOURS.

A TORNADO WARNING MEANS A TORNADO IS OCCURRING OR ABOUT TO OCCUR. IN OTHER WORDS...A TORNADO HAS BEEN SIGHTED...OR IS STRONGLY INDICATED BY DOPPLER RADAR. A TORNADO WARNING IS USUALLY ISSUED FOR ALL OR PART OF ONE COUNTY...AND ON OCCASION...PART OR ALL OF TWO OR THREE COUNTIES...AND IS USUALLY IN EFFECT FOR A 30 TO 60 MINUTE PERIOD.

KNOW WHAT TO DO WHEN A TORNADO THREATENS YOUR AREA!

WHEN A TORNADO WATCH IS ISSUED...HAVE A PLAN IN ORDER SO THAT YOU CAN QUICKLY MOVE TO A SAFE LOCATION IN THE EVENT THAT A WARNING IS ISSUED. IF YOU RESIDE IN A MANUFACTURED OR MOBILE HOME...OR IN A RECREATIONAL VEHICLE (RV)...THIS WOULD BE THE TIME TO CONSIDER MOVING TO A STURDIER BUILDING.

WHEN A TORNADO WARNING IS ISSUED...STAY INSIDE A STURDY BUILDING AND GO TO AN INTERIOR ROOM WITHOUT WINDOWS. IN A MULTI STORY BUILDING... GO TO THE LOWEST FLOOR. STAY IN A SAFE LOCATION UNTIL THE WARNING HAS EXPIRED AND THE THREAT OF A TORNADO HAS ENDED.

TORNADOES ARE MORE FREQUENT IN EAST CENTRAL FLORIDA THAN MOST PEOPLE REALIZE...AND LARGE...DEADLY LONG TRACK TORNADOES HAVE OCCURRED IN EAST CENTRAL FLORIDA DURING THE DRY SEASON.

THE DEADLIEST TORNADO OUTBREAK IN FLORIDA'S HISTORY OCCURRED THE NIGHT OF FEBRUARY 22 1998 WHEN SEVERAL LARGE TORNADOES SWEPT ACROSS CENTRAL FLORIDA KILLING 42 PEOPLE...DESTROYING 700 STRUCTURES AND CAUSING AN ESTIMATED 100 MILLION DOLLARS DAMAGE. THREE OF THE TORNADOES WERE RATED EF3 INTENSITY WHILE ANOTHER 2 TORNADOES WERE RATED AS EF2. THEN...IN THE EARLY MORNING HOURS OF FEBRUARY 2 2007...A SUPERCELL THUNDERSTORM PRODUCED TWO EF3 TORNADOES OVER NORTHERN LAKE COUNTY...KILLING 21 PEOPLE. THESE TORNADOES OCCURRED LATE AT NIGHT WHEN PEOPLE WERE SLEEPING WHICH LIKELY CONTRIBUTED TO THE LARGE NUMBER OF FATALITIES.

HERE ARE THE NOAA WEATHER RADIO TRANSMITTER FREQUENCIES FOR EAST CENTRAL FLORIDA AND THE COUNTIES THEY SERVE...

SUMTERVILLE (KPS-505)...SERVES LAKE COUNTY ON A FREQUENCY OF 162.500 MEGAHERTZ.

DAYTONA BEACH (KIH-26)...SERVES VOLUSIA...SEMINOLE...NORTHERN LAKE AND NORTHERN BREVARD COUNTIES ON A FREQUENCY OF 163.400 MEGAHERTZ.

ORLANDO (KIH-63)...SERVES ORANGE...SEMINOLE...VOLUSIA...LAKE AND OSCEOLA COUNTIES ON A FREQUENCY OF 162.475 MEGAHERTZ.

MELBOURNE (WXJ70)...SERVES BREVARD...OSCEOLA AND NORTHERN INDIAN RIVER COUNTIES ON A FREQUENCY OF 162.550 MEGAHERTZ.

FORT PIERCE (WWF69)...SERVES INDIAN RIVER...SAINT LUCIE...OKEECHOBEE AND MARTIN COUNTIES ON A FREQUENCY OF 162.425 MEGAHERTZ.

BELLE GLADE (WXM-58)...SERVES SOUTHERN OKEECHOBEE COUNTY ON A FREQUENCY OF 162.400 MEGAHERTZ.

WEST PALM BEACH (KEC-50)...SERVES MARTIN COUNTY ON A FREQUENCY OF 162.475 MEGAHERTZ.

\$\$

CRISTALDI

Storm Survey pictures from the Groveland and Ferndale areas.



Below is a summary Local Storm Report for this event as of 714 am and the report from the NWS Storm Survey in the Mascotte-Groveland areas:

NWUS52 KMLB 261214 LSRMLB

PRELIMINARY LOCAL STORM REPORT...SUMMARY NATIONAL WEATHER SERVICE MELBOURNE FL 714 AM EST WED JAN 26 2011

..TIME... ..EVENT... ...CITY LOCATION... ..LAT.LON...
..DATE... .MAG... .COUNTY LOCATION..ST. ..SOURCE....

..REMARKS..

TSTM WND GST LEESBURG M40.00 MPH LAKE 0518 PM 28.81N 81.88W

01/25/2011 M40.00 MPH FL ASOS

LEESBURG AIRPORT ASOS PEAK WIND 28036/2218

TSTM WND DMG GROVELAND LAKE 0521 PM 28.56N 81.85W FL EMERGENCY MNGR 01/25/2011

INTERSECTION OF SR 19/50 TREES DOWN ON 12 TO 20 HOMES.

REPORT FROM LAKE COUNTY EM.

0540 PM TSTM WND DMG APOPKA 01/25/2011 ORANGE 28.69N 81.51W FL FIRE DEPT/RESCUE

TREES DOWN LINDEN DRIVE. EAST OF SR436 AND NORTH OF

SR408.

0607 PM TSTM WND DMG LAKE MARY 01/25/2011 SEMINOLE 28.76N 81.33W FL INSURANCE CO

POWER LINES DOWN AT WESLEY LAKE AND MEADOW BAY COURT

0609 PM TSTM WND DMG SANFORD 28.79N 81.28W SEMINOLE FL LAW ENFORCEMENT 01/25/2011

POWER LINES DOWN LAUREL ROAD AND PINE CREST ROAD

TSTM WND DMG AZALEA PARK ORANGE 0611 PM 28.55N 81.30W 01/25/2011 FL FIRE DEPT/RESCUE

TREES DOWN LAKEVIEW DRIVE/N.BRION RD. ALSO US441/BOY

SCOUT RD.

WINTER SPRINGS 0613 PM DENSE FOG 28.68N 81.27W 01/25/2011 SEMINOLE FL LAW ENFORCEMENT

SANFORD PD REPORTED POWER LINES DOWN AT HAYES ROAD AND

EAST BAHAMA ROAD.

TSTM WND GST 0614 PM SANFORD 28.79N 81.28W

01/25/2011 M63.00 MPH SEMINOLE FL ASOS

SANFORD/ORLANDO AIRPORT ASOS PEAK WIND 27055/2314

0615 PM TSTM WND GST KISSIMMEE 28.30 01/25/2011 M39.00 MPH OSCEOLA FL AWOS 28.30N 81.41W

KISM METAR 2315Z 29022G35KT

0616 PM TSTM WND GST ORLANDO INTERNATIONAL A 28.43N 81.32W

01/25/2011 M44.00 MPH ORANGE FL ASOS

KMCO ASOS REMARK PK WND 28038/2316

0620 PM TSTM WND GST 5 N KISSIMMEE 28.38N 81.41W

01/25/2011 E60.00 MPH ORANGE FI. PUBLIC

> HUNTERS CREEK ESTIMATED WIND 60 MPH, SMALL TREE LIMBS DOWN, HEAVY RAIN 1.75-1.99 INCHES IN 40 MINUTES.

TSTM WND DMG GENEVA 0623 PM 28.74N 81.12W SEMINOLE FL LAW ENFORCEMENT 01/25/2011

SANFORD PD REPORTED POWER LINES DOWN AT OSCEOLA ROAD AND

OSCEOLA BLUFF LANE

0631 PM TSTM WND GST PORT ORANGE 01/25/2011 E60.00 MPH VOLUSIA 29.12N 81.03W FL TRAINED SPOTTER

0703 PM TSTM WND GST KENNEDY SPACE CENTER 28.52N 80.68W 01/25/2011 M60.00 MPH BREVARD FL OTHER FEDERAL

KTTS METAR REMARK PK WND 25052/03

TSTM WND GST KENNEDY SPACE CENTER 28.52N 80.68W M53.00 MPH BREVARD FL OTHER FEDERAL 0710 PM 01/25/2011 M53.00 MPH

KENNEDY SPACE CENTER KTTS SPECI 260010Z 30010G46KT.

0726 PM FUNNEL CLOUD PATRICK AIRFORCE BASE 28.24N 80.61W 01/25/2011 BREVARD FL OTHER FEDERAL

> OFFICAL METAR/SPECI FROM KCOF/PATRICK AFB. FUNNEL CLOUD OBSERVED SW MOVING NE. NIGHT VISION GLASSES USED IN THIS OBSERVATION.

WNW INDIALANTIC 28.09N 80.57W 0812 PM FLOOD FL TRAINED SPOTTER 01/25/2011 BREVARD

> ALONG A1A SOUTH AND AROUND SR192. FLOODED, WATER UP TO DOORS ON MOST CARS. POWER OUTAGE ALSO.

0829 PM TSTM WND GST VERO BEACH 27.65 01/25/2011 M39.00 MPH INDIAN RIVER FL ASOS 27.65N 80.39W

VERO BEACH AIRPORT ASOS KVRB SPECI 260129Z 29020G34KT, ALSO IN REMARKS PK WND 30034/0124

0836 PM TSTM WND GST MELBOURNE 28.08 01/25/2011 M46.00 MPH BREVARD FL ASOS 28.08N 80.61W

MELBOURNE INTL ARPT KMLB METAR 0053Z REMARK PK WND

30040/0036

2 S OKEECHOBEE 2/.ZIN
FL PUBLIC 0845 PM HAIL 27.21N 80.83W 01/25/2011 E0.88 INCH OKEECHOBEE

PUBLIC REPORT VIA THE INTERNET. ALSO RAIN 0.25-0.49 IN 5

MINUTES.

& &

\$\$

JRC

000

NWUS52 KMLB 261635

LSRMLB

PRELIMINARY LOCAL STORM REPORT NATIONAL WEATHER SERVICE MELBOURNE FL 1135 AM EST WED JAN 26 2011

.TIME... .EVENT... ..CITY LOCATION... .LAT.LON...
.DATE... .MAG... .COUNTY LOCATION..ST.. .SOURCE...

..REMARKS..

0520 PM TSTM WND DMG 1 WNW GROVELAND 28.57N 81.87W 01/25/2011 LAKE FL NWS STORM SURVEY

ESTIMATED 60-70 MPH STRAIGHT LINE WINDS. AREA OF SPORADIC WIND DAMAGE APPROXIMATELY 1.5 MILES IN LENGTH. SEVERAL HOMES WITH STRUCTURAL DAMAGE DUE TO FALLEN TREES. ONE HOME WITH A TIN ROOF PEELED OFF. OCCURRED APPROXIMATELY FROM 520 PM TO 525 PM.

& &

\$\$

JRC

SEL7

URGENT - IMMEDIATE BROADCAST REQUESTED TORNADO WATCH NUMBER 7 NWS STORM PREDICTION CENTER NORMAN OK 210 PM EST TUE JAN 25 2011

THE NWS STORM PREDICTION CENTER HAS ISSUED A TORNADO WATCH FOR PORTIONS OF

MUCH OF THE FLORIDA PENINSULA COASTAL WATERS

EFFECTIVE THIS TUESDAY AFTERNOON AND EVENING FROM 210 PM UNTIL 900 PM EST.

TORNADOES...HAIL TO 0.5 INCH IN DIAMETER...THUNDERSTORM WIND GUSTS TO 70 MPH...AND DANGEROUS LIGHTNING ARE POSSIBLE IN THESE AREAS.

THE TORNADO WATCH AREA IS APPROXIMATELY ALONG AND 85 STATUTE MILES EAST AND WEST OF A LINE FROM 40 MILES SOUTH SOUTHWEST OF AVON PARK FLORIDA TO 15 MILES NORTHWEST OF ST AUGUSTINE FLORIDA. FOR A COMPLETE DEPICTION OF THE WATCH SEE THE ASSOCIATED WATCH OUTLINE UPDATE (WOUS64 KWNS WOU7).

REMEMBER...A TORNADO WATCH MEANS CONDITIONS ARE FAVORABLE FOR TORNADOES AND SEVERE THUNDERSTORMS IN AND CLOSE TO THE WATCH AREA. PERSONS IN THESE AREAS SHOULD BE ON THE LOOKOUT FOR THREATENING WEATHER CONDITIONS AND LISTEN FOR LATER STATEMENTS AND POSSIBLE WARNINGS.

DISCUSSION...SQUALL LINE NERN GULF WILL BE MOVING ONSHORE INTO AN INCREASINGLY FAVORABLE AIR MASS FOR SEVERE STORMS AND POSSIBLE SUPERCELLS. MLCAPES HAVE CLIMBED TO AOA 500 J/KG ALONG WITH STEADILY IMPROVING SHEAR PROFILES WITH APPROACH OF STRONG UPPER TROUGH AND SURFACE LOW. IN ADDITION TO POTENTIAL SEVERE INCLUDING ISOLATED TORNADOES WITH THE SQUALL LINE...MORE DISCRETE CONVECTION IS NOW DEVELOPING IN WCENTRAL FL AND WILL POTENTIALLY DEVELOP INTO LOW TOPPED SUPERCELLS/POSSIBLE TORNADOES AS THEY TRACK NEWD ACROSS CENTRAL AND NERN FL AHEAD OF THE SQUALL LINE THIS AFTERNOON.

AVIATION...TORNADOES AND A FEW SEVERE THUNDERSTORMS WITH HAIL SURFACE AND ALOFT TO 0.5 INCH. EXTREME TURBULENCE AND SURFACE WIND GUSTS TO 60 KNOTS. A FEW CUMULONIMBI WITH MAXIMUM TOPS TO 450. MEAN STORM MOTION VECTOR 24035.

SPSMLB

SPECIAL WEATHER STATEMENT NATIONAL WEATHER SERVICE MELBOURNE FL 345 PM EST TUE JAN 25 2011

FLZ041-044>046-053-144-252200-INLAND VOLUSIA-NORTHERN LAKE-ORANGE-OSCEOLA-SEMINOLE-SOUTHERN LAKE-345 PM EST TUE JAN 25 2011

...FAST MOVING STRONG TO SEVERE STORMS WITH THE POTENTIAL FOR DESTRUCTIVE WINDS WILL PUSH INTO LAKE COUNTY BEGINNING AROUND 500 PM...

...SHOWERS AND STORMS WILL ALSO IMPACT NORTHWEST OSCEOLA AND WESTERN SEMINOLE...ORANGE AND VOLUSIA COUNTIES THROUGH EARLY EVENING...

AT 345 PM...DOPPLER RADAR SHOWED A VERY INTENSE LINE OF STRONG STORMS PUSHING INTO THE WEST COAST OF FLORIDA FROM CEDAR KEY SOUTHWARD ACROSS CITRUS...HERNANDO AND PASCO COUNTIES...TO PALM HARBOR...JUST NORTH OF SAINT PETERSBURG.

THIS BAND WILL PUSH RAPIDLY EASTWARD AT 40 TO 45 MPH...THROUGH WESTERN FLORIDA AND TOWARD LAKE COUNTY...REACHING COMMUNITIES FROM MASCOTTE TO LEESBURG...LADY LAKE AND THE VILLAGES BY 530 PM. STRONG WIND GUSTS IN EXCESS OF 50 MPH...HAIL AND FREQUENT CLOUD TO GROUND LIGHTNING IS EXPECTED TO ACCOMPANY THIS ACTIVITY.

THE BAND WILL BE PRECEDED BY SCATTERED HEAVY RAIN SHOWERS...WHICH WILL BEGIN BETWEEN 430 AND 500 PM. THE MAIN BAND OF STORMS WILL EVENTUALLY PUSH INTO WESTERN SECTIONS OF OSCEOLA...ORANGE....SEMINOLE AND VOLUSIA COUNTIES DURING THE EVENING...BEGINNING AROUND 630 PM.

\$\$

CRISTALDI

WUUS52 KMLB 252132 SVRMLB FLC069-095-117-127-252230-/O.NEW.KMLB.SV.W.0001.110125T2132Z-110125T2230Z/

BULLETIN - EAS ACTIVATION REQUESTED SEVERE THUNDERSTORM WARNING NATIONAL WEATHER SERVICE MELBOURNE FL 432 PM EST TUE JAN 25 2011

THE NATIONAL WEATHER SERVICE IN MELBOURNE HAS ISSUED A

- * SEVERE THUNDERSTORM WARNING FOR... LAKE COUNTY IN FLORIDA WESTERN ORANGE COUNTY IN FLORIDA WESTERN SEMINOLE COUNTY IN FLORIDA NORTHWESTERN VOLUSIA COUNTY IN FLORIDA
- * UNTIL 530 PM EST.
- * AT 421 PM EST...NATIONAL WEATHER SERVICE METEOROLOGISTS DETECTED A LINE OF SEVERE THUNDERSTORMS CAPABLE OF PRODUCING DAMAGING WINDS IN EXCESS OF 60 MPH ADN QUARTER SIZED HAIL.

THESE STORMS WERE LOCATED ALONG A LINE EXTENDING FROM 25 MILES WEST OF THE VILLAGES TO 40 MILES WEST OF MASCOTTE...MOVING TOWARD THE EAST-NORTHEAST AT 45 MPH.

* OTHER LOCATIONS IN THE WARNING INCLUDE...BUT ARE NOT LIMITED TO... LADY LAKE...LEESBURG...TAVARES...ZELLWOOD...WINTER PARK...WINTER GARDEN...WINDERMERE...THE ATTACTIONS AREA...AND APOPKA.

PRECAUTIONARY/PREPAREDNESS ACTIONS...

SEVERE THUNDERSTORMS PRODUCE DAMAGING WINDS IN EXCESS OF 58 MILES AN HOUR AND OR LARGE DESTRUCTIVE HAIL. FREQUENT TO EXCESSIVE LIGHTNING AND VERY HEAVY RAIN WILL ALSO BE POSSIBLE. IF THE STORM APPROACHES YOU...SEEK SHELTER IN AN ENCLOSED BUILDING ON THE LOWEST FLOOR. KEEP AWAY FROM WINDOWS.

A TORNADO WATCH REMAINS IN EFFECT UNTIL 900 PM EST TUESDAY EVENING FOR EAST CENTRAL FLORIDA. SEVERE THUNDERSTORMS CAN AND DO PRODUCE TORNADOES WITH LITTLE OR NO ADVANCE WARNING. IF A TORNADO IS SPOTTED...ACT QUICKLY AND MOVE TO A PLACE OF SAFETY IN A STURDY STRUCTURE...SUCH AS A SMALL INTERIOR ROOM.

&&

LAT...LON 2896 8196 2896 8166 2929 8165 2932 8168 2940 8141 2834 8132 2834 8179 2835 8180 2834 8195 TIME...MOT...LOC 2128Z 252DEG 39KT 2900 8230 2885 8228 2872 8234 2864 8244 2855 8252 2846 8247 2830 8259

\$\$

Tornado Warnings

WFUS52 KMLB 252228 TORMLB FLC069-095-127-252315-/O.NEW.KMLB.TO.W.0003.110125T2228Z-110125T2315Z/

BULLETIN - EAS ACTIVATION REQUESTED TORNADO WARNING NATIONAL WEATHER SERVICE MELBOURNE FL 528 PM EST TUE JAN 25 2011

THE NATIONAL WEATHER SERVICE IN MELBOURNE HAS ISSUED A

- * TORNADO WARNING FOR...
 LAKE COUNTY IN FLORIDA...
 THIS INCLUDES THE CITIES OF...TAVARES...PAISLEY...MOUNT PLYMOUTH...
 MOUNT DORA...HOWEY IN THE HILLS...FERNDALE...EUSTIS...CASSIA...
 NORTHWESTERN ORANGE COUNTY IN FLORIDA...
 THIS INCLUDES THE CITIES OF...ZELLWOOD...WINTER GARDEN...LAKE
 APOPKA...APOPKA...
 WEST CENTRAL VOLUSIA COUNTY IN FLORIDA...
- * UNTIL 615 PM EST.
- * AT 526 PM EST...NATIONAL WEATHER SERVICE DOPPLER RADAR INDICATED A SEVERE THUNDERSTORM CAPABLE OF PRODUCING A TORNADO 7 MILES SOUTHEAST OF LAKE LOUISA...OR ABOUT 7 MILES WEST OF MAGIC KINGDOM. THIS TORNADO WAS MOVING NORTH NORTHEAST AT 40 MPH.
- * OTHER LOCATIONS IN THE WARNING INCLUDE BUT ARE NOT LIMITED TO CLERMONT...FERNDALE...WEKIWA SPRINGS STATE PARK AND CLERMONT

TORNADOES ARE OFTEN WRAPPED IN HEAVY RAIN AND ARE HARD TO SEE OR

HEAR UNTIL THEY ARE VERY CLOSE. DO NOT GET CAUGHT OFFGUARD!

PRECAUTIONARY/PREPAREDNESS ACTIONS...

THE SAFEST PLACE TO BE DURING A TORNADO IS IN A STRONG BUILDING ON THE LOWEST FLOOR. MOVE TO AN INTERIOR ROOM...SUCH AS A BATHROOM OR CLOSET AND KEEP AWAY FROM WINDOWS. GET UNDER A WORKBENCH OR OTHER PIECE OF STURDY FURNITURE. USE BLANKETS OR PILLOWS TO COVER YOUR BODY.

EVACUATE MOBILE HOMES OR VEHICLES FOR MORE SUBSTANTIAL SHELTER. HEAD TO THE NEAREST STURDY BUILDING. PUT AS MANY WALLS BETWEEN YOU AND THE TORNADO AS POSSIBLE.

&&

LAT...LON 2896 8172 2897 8166 2905 8166 2906 8164 2922 8165 2928 8163 2892 8130 2885 8135 2887 8136 2883 8141 2877 8141 2833 8173 2833 8175 2838 8189 TIME...MOT...LOC 2227Z 180DEG 0KT 2839 8169

\$\$

15 WFUS52 KMLB 252255 TORMLB FLC069-095-117-127-260000-/O.NEW.KMLB.TO.W.0004.110125T2255Z-110126T0000Z/

BULLETIN - EAS ACTIVATION REQUESTED TORNADO WARNING NATIONAL WEATHER SERVICE MELBOURNE FL 555 PM EST TUE JAN 25 2011

THE NATIONAL WEATHER SERVICE IN MELBOURNE HAS ISSUED A

* TORNADO WARNING FOR...
EASTERN LAKE COUNTY IN FLORIDA...
THIS INCLUDES THE CITIES OF...MOUNT PLYMOUTH...CASSIA...
WESTERN ORANGE COUNTY IN FLORIDA...
THIS INCLUDES THE CITIES OF...WINDERMERE
WESTERN SEMINOLE COUNTY IN FLORIDA...
THIS INCLUDES THE CITIES OF...WEKIVA SPRINGS...SANFORD...
LONGWOOD...LAKE MARY...FOREST CITY...CASSELBERRY...ALTAMONTE SPRINGS...
WESTERN VOLUSIA COUNTY IN FLORIDA...

- * UNTIL 700 PM EST.
- * AT 551 PM EST...NATIONAL WEATHER SERVICE DOPPLER RADAR INDICATED A SEVERE THUNDERSTORM CAPABLE OF PRODUCING A TORNADO NEAR WINDERMERE...MOVING NORTH NORTHEAST AT 45 MPH.
- * OTHER LOCATIONS IN THE WARNING INCLUDE BUT ARE NOT LIMITED TO WINDERMERE...PINE HILLS...ORLOVISTA...FERN PARK...AND WEKIWA SPRINGS STATE PARK.

THE IMMEDIATE DANGER OF A TORNADO IS HIGH. PEOPLE IN THE PATH OF THIS DEVELOPING TORNADO ARE URGED TO QUICKLY PREPARE FOR ITS APPROACH. THIS IS A DANGEROUS SITUATION! ACT NOW AS SECONDS CAN SAVE LIVES! TAKE COVER NOW! TAKE COVER NOW!

PRECAUTIONARY/PREPAREDNESS ACTIONS...

THE SAFEST PLACE TO BE DURING A TORNADO IS IN A STRONG BUILDING ON THE LOWEST FLOOR...IN AN INTERIOR ROOM SUCH AS A BATHROOM OR CLOSET. KEEP AWAY FROM WINDOWS. GET UNDER A WORKBENCH OR OTHER PIECE OF

STURDY FURNITURE. USE BLANKETS OR PILLOWS TO COVER YOUR BODY.

&&

LAT...LON 2941 8113 2834 8135 2835 8173 2938 8142 2927 8141 2927 8117 2933 8115 2941 8115 TIME...MOT...LOC 2253Z 202DEG 54KT 2853 8155

\$\$

15 WFUS52 KMLB 252308 TORMLB FLC093-097-260000-/O.NEW.KMLB.TO.W.0005.110125T2308Z-110126T0000Z/

BULLETIN - EAS ACTIVATION REQUESTED TORNADO WARNING NATIONAL WEATHER SERVICE MELBOURNE FL 608 PM EST TUE JAN 25 2011

THE NATIONAL WEATHER SERVICE IN MELBOURNE HAS ISSUED A

- * TORNADO WARNING FOR...
 NORTHWESTERN OKEECHOBEE COUNTY IN FLORIDA...
 SOUTHERN OSCEOLA COUNTY IN FLORIDA...
 THIS INCLUDES THE CITIES OF...YEEHAW JUNCTION...LAKE MARIAN...
 KENANSVILLE...
- * UNTIL 700 PM EST.
- * AT 605 PM EST...NATIONAL WEATHER SERVICE METEOROLOGISTS DETECTED A SEVERE THUNDERSTORM CAPABLE OF PRODUCING A TORNADO 13 MILES WEST OF KISSIMMEE PRAIRIE PRESERVE...MOVING NORTHEAST AT 40 MPH.
- * THE TORNADO WILL OTHERWISE REMAIN OVER MAINLY RURAL AREAS OF THE INDICATED COUNTIES.

PRECAUTIONARY/PREPAREDNESS ACTIONS...

THE SAFEST PLACE TO BE DURING A TORNADO IS IN A STRONG BUILDING ON THE LOWEST FLOOR...IN AN INTERIOR ROOM SUCH AS A BATHROOM OR CLOSET. KEEP AWAY FROM WINDOWS. GET UNDER A WORKBENCH OR OTHER PIECE OF STURDY FURNITURE. USE BLANKETS OR PILLOWS TO COVER YOUR BODY.

EVACUATE MOBILE HOMES OR VEHICLES FOR MORE SUBSTANTIAL SHELTER. IF NO SHELTER IS AVAILABLE...LIE FLAT IN THE NEAREST DITCH OR OTHER LOW SPOT AND COVER YOUR HEAD WITH YOUR HANDS.

THE TORNADO WILL LIKELY BE WRAPPED IN HEAVY RAIN MAKING IT DIFFICULT TO SEE. BE SMART AND REACT NOW!

&&

LAT...LON 2754 8121 2757 8119 2758 8116 2764 8114 2772 8116 2773 8118 2778 8119 2804 8087 2773 8088 2773 8087 2761 8086 2748 8120 TIME...MOT...LOC 2307Z 230DEG 29KT 2756 8128

\$\$

WFUS52 KMLB 252321 TORMLB FLC009-095-117-127-260015-/O.NEW.KMLB.TO.W.0006.110125T2321Z-110126T0015Z/

BULLETIN - EAS ACTIVATION REQUESTED TORNADO WARNING

NATIONAL WEATHER SERVICE MELBOURNE FL 621 PM EST TUE JAN 25 2011

THE NATIONAL WEATHER SERVICE IN MELBOURNE HAS ISSUED A

* TORNADO WARNING FOR...

NORTHERN BREVARD COUNTY IN FLORIDA...

THIS INCLUDES THE CITIES OF...SCOTTSMOOR...MIMS...HAULOVER CANAL

EASTERN ORANGE COUNTY IN FLORIDA...

THIS INCLUDES THE CITIES OF...ORLANDO INTERNATIONAL AIRPORT...

CONWAY...CHRISTMAS...BITHLO...AZALEA PARK...

SEMINOLE COUNTY IN FLORIDA...

THIS INCLUDES THE CITIES OF...WINTER SPRINGS...SANFORD...OVIEDO...

LAKE JESSUP...GOLDENROD...GENEVA...

EASTERN VOLUSIA COUNTY IN FLORIDA...

THIS INCLUDES THE CITIES OF...OAK HILL...NEW SMYRNA BEACH...SPORT ORANGE...PONCE INLET...OSTEEN...ORMOND BEACH...MAYTOWN...LAKE MONROE...LAKE HELEN...HOLLY HILL...EDGEWATER...DELTONA...DAYTONA BEACH...

- * UNTIL 715 PM EST.
- * AT 619 PM EST...NATIONAL WEATHER SERVICE DOPPLER RADAR INDICATED A LINE OF SEVERE THUNDERSTORMS CAPABLE OF PRODUCING TORNADOES FROM JUST WEST OF PORT ORANGE TO SANFORD TO NEAR LAKE MARY. THESE STORMS WERE MOVING NORTHEAST AT 50 MPH.
- * OTHER LOCATIONS IN THE WARNING INCLUDE BUT ARE NOT LIMITED TO ORMOND BY THE SEA...KLONDIKE BEACH...ELDORA...BETHUNE BEACH...
 WILBUR BY THE SEA...MIDWAY...DAYTONA BEACH INTL SPEEDWAY...DAYTONA INTERNATIONAL SPEEDWAY AND APOLLO BEACH

THESE STORMS ARE CAPABLE OF PRODUCING A TORNADO AT ANY TIME. PEOPLE IN THE PATH OF THIS STORM SHOULD ACT NOW IN ORDER TO PROTECT THEMSELVES. DO NOT WAIT FOR THE TORNADO TO DEVELOP BEFORE ACTING...YOU MAY NOT SEE OR HEAR ITS APPROACH. DO NOT GET CAUGHT OFF GUARD!

PRECAUTIONARY/PREPAREDNESS ACTIONS...

THE SAFEST PLACE TO BE DURING A TORNADO IS IN A STRONG BUILDING ON THE LOWEST FLOOR...IN AN INTERIOR ROOM SUCH AS A BATHROOM OR CLOSET. KEEP AWAY FROM WINDOWS. GET UNDER A WORKBENCH OR OTHER PIECE OF STURDY FURNITURE. USE BLANKETS OR PILLOWS TO COVER YOUR BODY.

THE TORNADO WILL LIKELY BE WRAPPED IN HEAVY RAIN MAKING IT DIFFICULT TO SEE. BE SMART AND REACT NOW!

&&

LAT...LON 2915 8096 2854 8056 2853 8058 2858 8061

2853 8062 2850 8073 2860 8073 2859 8076

2864 8079 2869 8079 2871 8075 2879 8084

2849 8077 2834 8139 2927 8119 2927 8115

2942 8116 2943 8109

TIME...MOT...LOC 2319Z 180DEG 0KT 2872 8091

\$\$

15

WFUS52 KMLB 252329 TORMLB FLC009-095-097-260030-/O.NEW.KMLB.TO.W.0007.110125T2329Z-110126T0030Z/

BULLETIN - EAS ACTIVATION REQUESTED

TORNADO WARNING NATIONAL WEATHER SERVICE MELBOURNE FL 629 PM EST TUE JAN 25 2011

THE NATIONAL WEATHER SERVICE IN MELBOURNE HAS ISSUED A

* TORNADO WARNING FOR...
SOUTHEASTERN ORANGE COUNTY IN FLORIDA...
OSCEOLA COUNTY IN FLORIDA...
THIS INCLUDES THE CITIES OF...WEST LAKE TOHO...SAINT CLOUD...
NARCOOSSEE...LAKE KISSIMMEE...KISSIMMEE...HOLOPAW...EAST LAKE
TOHO...BUENA VENTURA LAKES...
CENTRAL BREVARD COUNTY IN FLORIDA...
THIS INCLUDES THE CITIES OF...SHARPES...PORT CANAVERAL...MERRITT
ISLAND...CAPE CANAVERAL...ROCKLEDGE...PORT SAINT JOHN...LONE
CABBAGE FISH CAMP...COCOA BEACH...COCOA...

- * UNTIL 730 PM EST.
- * AT 623 PM EST...NATIONAL WEATHER SERVICE METEOROLOGISTS DETECTED A SEVERE THUNDERSTORM CAPABLE OF PRODUCING A TORNADO NEAR LAKE KISSIMMEE...MOVING NORTHEAST AT 40 MPH.

THIS CELL WAS BEING TRAILED BY A SQUALL LINE...LOCATED FROM NEAR ORLANDO INTERNATIONAL AIRPORT TO KISSIMMEE AND POINCIANA. THIS LINE WILL HAVE THE POTENTIAL TO PRODUCE A RAPIDLY DEVELOPING TORNADO AT ANY TIME.

* OTHER LOCATIONS IN THE WARNING INCLUDE BUT ARE NOT LIMITED TO CAMPBELL...HARMONY...LAKE MARY JANE...SUNTREE...VIERA AND CANAVERAL GROVES.

PRECAUTIONARY/PREPAREDNESS ACTIONS...

THE SAFEST PLACE TO BE DURING A TORNADO IS IN A STRONG BUILDING ON THE LOWEST FLOOR...IN AN INTERIOR ROOM SUCH AS A BATHROOM OR CLOSET. KEEP AWAY FROM WINDOWS. GET UNDER A WORKBENCH OR OTHER PIECE OF STURDY FURNITURE. USE BLANKETS OR PILLOWS TO COVER YOUR BODY.

EVACUATE MOBILE HOMES OR VEHICLES FOR MORE SUBSTANTIAL SHELTER. IF NO SHELTER IS AVAILABLE...LIE FLAT IN THE NEAREST DITCH OR OTHER LOW SPOT AND COVER YOUR HEAD WITH YOUR HANDS.

&&

LAT...LON 2834 8148 2849 8077 2834 8072 2849 8074 2852 8061 2839 8066 2839 8064 2854 8056 2827 8059 2825 8062 2838 8062 2839 8064 2823 8064 2778 8119 2806 8145 2802 8138 2807 8135 2808 8145 2814 8151 TIME...MOT...LOC 2327Z 230DEG 33KT 2800 8123

\$\$

WFUS52 KMLB 260022 TORMLB FLC009-061-097-260115-/O.NEW.KMLB.TO.W.0008.110126T0022Z-110126T0115Z/

BULLETIN - EAS ACTIVATION REQUESTED TORNADO WARNING NATIONAL WEATHER SERVICE MELBOURNE FL 722 PM EST TUE JAN 25 2011

THE NATIONAL WEATHER SERVICE IN MELBOURNE HAS ISSUED A

* TORNADO WARNING FOR...
SOUTHERN BREVARD COUNTY IN FLORIDA...
THIS INCLUDES THE CITIES OF...PORT CANAVERAL...MERRITT ISLAND...

CAPE CANAVERAL...SATELLITE BEACH...ROCKLEDGE...PATRICK AIRFORCE BASE...PALM BAY...MELBOURNE...MALABAR...INDIALANTIC...GRANT...COCOA BEACH...CAMP HOLLY FISH CAMP...BAREFOOT BAY...

EXTREME NORTHERN INDIAN RIVER COUNTY IN FLORIDA...
THIS INCLUDES THE CITIES OF...SEBASTIAN INLET...ROSELAND...

EAST CENTRAL OSCEOLA COUNTY IN FLORIDA...
THIS INCLUDES THE CITIES OF...LAKE MARIAN...KENANSVILLE...

* AT 715 PM EST...NATIONAL WEATHER SERVICE METEOROLOGISTS DETECTED A LINE OF SEVERE THUNDERSTORMS CAPABLE OF PRODUCING TORNADO ALONG A LINE EXTENDING FROM COCOA BEACH TO VIERA TO CAMP HOLLY FISH CAMP TO 7 MILES NORTHEAST OF KENANSVILLE...MOVING EAST-NORTHEAST AT 35 MPH.

ANOTHER STORM CELL WITH THE POTENTIAL TO PRODUCE A TORNADO AND STRONG DAMAGAING WIND GUSTS WAS APPROACHING PALM BAY AND MALABAR FORM THE SOUTHWEST.

* OTHER LOCATIONS IN THE WARNING INCLUDE BUT ARE NOT LIMITED TO SUNTREE...INDIAN HARBOUR BEACH...WEST MELBOURNE...MELBOURNE BEACH...MICCO AND SEBASTIAN INLET RECREATION.

PEOPLE IN THE MENTIONED AREAS SHOULD WATCH AND LISTEN FOR THE APPROACH OF THIS TORNADO OR OTHER TORNADOES AND BE READY TO TAKE ACTION.

IF A TORNADO PASSES BY YOUR AREA...PLEASE INFORM THE NATIONAL WEATHER SERVICE SO THAT WARNING INFORMATION CAN BE UPDATED. YOUR REPORT COULD SAVE LIVES!

PRECAUTIONARY/PREPAREDNESS ACTIONS...

THE SAFEST PLACE TO BE DURING A TORNADO IS IN A STRONG BUILDING ON THE LOWEST FLOOR...IN AN INTERIOR ROOM SUCH AS A BATHROOM OR CLOSET. KEEP AWAY FROM WINDOWS. GET UNDER A WORKBENCH OR OTHER PIECE OF STURDY FURNITURE. USE BLANKETS OR PILLOWS TO COVER YOUR BODY.

EVACUATE MOBILE HOMES OR VEHICLES FOR MORE SUBSTANTIAL SHELTER. IF NO SHELTER IS AVAILABLE...LIE FLAT IN THE NEAREST DITCH OR OTHER LOW SPOT AND COVER YOUR HEAD WITH YOUR HANDS.

&&

LAT...LON 2794 8052 2783 8047 2780 8121 2784 8124 2812 8084 2822 8082 2837 8074 2834 8071 2843 8070 2844 8066 2827 8066 2823 8063 2842 8063 2845 8053 2840 8059 2820 8059 2808 8056 2782 8042 TIME...MOT...LOC 0020Z 261DEG 32KT 2833 8058 2823 8072 2814 8074 2797 8091

\$\$

WFUS52 KMLB 260112 TORMLB FLC061-093-111-260215-/O.NEW.KMLB.TO.W.0009.110126T0112Z-110126T0215Z/

BULLETIN - EAS ACTIVATION REQUESTED TORNADO WARNING NATIONAL WEATHER SERVICE MELBOURNE FL 812 PM EST TUE JAN 25 2011

THE NATIONAL WEATHER SERVICE IN MELBOURNE HAS ISSUED A

^{*} UNTIL 815 PM EST.

^{*} TORNADO WARNING FOR...

SOUTHEASTERN INDIAN RIVER COUNTY IN FLORIDA...
THIS INCLUDES THE CITIES OF...SEBASTIAN...WINTER BEACH...WABASSO...
VERO BEACH SOUTH...VERO BEACH...SEBASTIAN INLET...INDIAN RIVER
SHORES...GIFFORD...

OKEECHOBEE COUNTY IN FLORIDA...
THIS INCLUDES THE CITIES OF...OKEECHOBEE...FORT DRUM...BASINGER...

NORTHERN ST. LUCIE COUNTY IN FLORIDA...
THIS INCLUDES THE CITY OF INDRIO...

- * UNTIL 915 PM EST.
- * AT 806 PM EST...NATIONAL WEATHER SERVICE METEOROLOGISTS DETECTED SEVERAL CIRCULATION CAPABLE OF PRODUCING TORNADOES...ALONG A SQUALL LINE PUSHING INTO INDIAN RIVER...SAINT LUCIE AND MARTIN COUNTIES.

THE CIRCULATIONS WERE LOCATED NEAR VERO LAKE ESTATES...FORT DRUM AND JUST SOUTH OF BASINGER...AND WERE MOVING EAST AT 35 MPH.

* OTHER LOCATIONS IN THE WARNING INCLUDE BUT ARE NOT LIMITED TO FOUR SEASONS ESTATES...VERO LAKE ESTATES...SEBASTIAN INLET RECREATION... LAKEWOOD PARK...VERO BEACH HIGHLANDS...SOUTH BEACH...SAINT LUCIE AIRPORT...SAINT LUCIE VILLAGE AND QUEENS COVE

PRECAUTIONARY/PREPAREDNESS ACTIONS...

THE SAFEST PLACE TO BE DURING A TORNADO IS IN A STRONG BUILDING ON THE LOWEST FLOOR...IN AN INTERIOR ROOM SUCH AS A BATHROOM OR CLOSET. KEEP AWAY FROM WINDOWS. GET UNDER A WORKBENCH OR OTHER PIECE OF STURDY FURNITURE. USE BLANKETS OR PILLOWS TO COVER YOUR BODY.

EVACUATE MOBILE HOMES OR VEHICLES FOR MORE SUBSTANTIAL SHELTER. IF NO SHELTER IS AVAILABLE...LIE FLAT IN THE NEAREST DITCH OR OTHER LOW SPOT AND COVER YOUR HEAD WITH YOUR HANDS.

TORNADOES AT NIGHT ARE DIFFICULT TO SEE. WATCH FOR THE POPPING OF ELECTRIC LINES AND TRANSFORMERS OR LISTEN FOR THE SOUND OF LOUD RUMBLING AS THAT OF AN APPROACHING FREIGHT TRAIN. TORNADOES ARE OFTEN ASSOCIATED WITH STORMS WHICH ALSO PRODUCE LARGE HAIL AND EXCESSIVE LIGHTNING.

ANY TORNADO WILL ALSO BE WRAPPED IN HEAVY RAIN MAKING IT DIFFICULT TO SEE. BE SMART AND REACT NOW!

&&

LAT...LON 2749 8033 2747 8033 2716 8089 2722 8097 2730 8102 2741 8105 2784 8047 2775 8042 2771 8040 2775 8040 2781 8045 2786 8045 2786 8044 2768 8035 2769 8035 2762 8034 2749 8029

TIME...MOT...LOC 0109Z 280DEG 29KT 2756 8076

\$\$

WFUS52 KMLB 260136 TORMLB FLC085-093-111-260230-/O.NEW.KMLB.TO.W.0010.110126T0136Z-110126T0230Z/

BULLETIN - EAS ACTIVATION REQUESTED TORNADO WARNING NATIONAL WEATHER SERVICE MELBOURNE FL 836 PM EST TUE JAN 25 2011

THE NATIONAL WEATHER SERVICE IN MELBOURNE HAS ISSUED A

* TORNADO WARNING FOR...
SOUTHEASTERN OKEECHOBEE COUNTY IN FLORIDA...

THIS INCLUDES THE CITY OF OKEECHOBEE...

SOUTHERN ST. LUCIE COUNTY IN FLORIDA...
THIS INCLUDES THE CITIES OF...WALTON...FORT PIERCE INLET...WHITE
CITY...SAINT LUCIE NUCLEAR PLANT...PORT SAINT LUCIE...FORT
PIERCE...

MARTIN COUNTY IN FLORIDA...
THIS INCLUDES THE CITIES OF...STUART...PORT MAYACA...PALM CITY...
JENSEN BEACH...INDIANTOWN...HOBE SOUND...

- * UNTIL 930 PM EST.
- * AT 829 PM EST...NATIONAL WEATHER SERVICE METEOROLOGISTS DETECTED A LINE OF SEVERE THUNDERSTORMS CAPABLE OF PRODUCING A TORNADO ALONG A LINE EXTENDING FROM 15 MILES WEST OF FORT PIERCE TO 13 MILES NORTHEAST OF OKEECHOBEE...TO 7 MILES SOUTH OF OKEECHOBEE...MOVING EAST AT 45 MPH.
- * OTHER LOCATIONS IN THE WARNING INCLUDE BUT ARE NOT LIMITED TO INDIAN RIVER ESTATES...WHITE CITY...PORT SAINT LUCIE RIVER PARK... NORTH RIVER SHORES...ROCKY POINT...PORT SALERNO...HOBE SOUND BEACH...JOHNATHAN DICKINSON STATE PARK...JONATHAN DICKINSON STATE PARK AND JUPITER ISLAND

PRECAUTIONARY/PREPAREDNESS ACTIONS...

THE SAFEST PLACE TO BE DURING A TORNADO IS IN A STRONG BUILDING ON THE LOWEST FLOOR...IN AN INTERIOR ROOM SUCH AS A BATHROOM OR CLOSET. KEEP AWAY FROM WINDOWS. GET UNDER A WORKBENCH OR OTHER PIECE OF STURDY FURNITURE. USE BLANKETS OR PILLOWS TO COVER YOUR BODY.

EVACUATE MOBILE HOMES OR VEHICLES FOR MORE SUBSTANTIAL SHELTER. IF NO SHELTER IS AVAILABLE...LIE FLAT IN THE NEAREST DITCH OR OTHER LOW SPOT AND COVER YOUR HEAD WITH YOUR HANDS.

TORNADOES AT NIGHT ARE DIFFICULT TO SEE. WATCH FOR THE POPPING OF ELECTRIC LINES AND TRANSFORMERS OR LISTEN FOR THE SOUND OF LOUD RUMBLING AS THAT OF AN APPROACHING FREIGHT TRAIN. TORNADOES ARE OFTEN ASSOCIATED WITH STORMS WHICH ALSO PRODUCE LARGE HAIL AND EXCESSIVE LIGHTNING.

THE TORNADO WILL LIKELY BE WRAPPED IN HEAVY RAIN MAKING IT DIFFICULT TO SEE. BE SMART AND REACT NOW!

&&

LAT...LON 2711 8067 2716 8073 2720 8079 2729 8067 2749 8029 2720 8016 2717 8016 2716 8019 2715 8015 2697 8008 2697 8014 2695 8015 2695 8061

TIME...MOT...LOC 0134Z 270DEG 47KT 2759 8035 2754 8049 2746 8050 2735 8058 2738 8065 2730 8072 2722 8070 2714 8078